

Viewpoint 1- LEFT SIDE - Pitmore Road



Viewpoint 2- LEFT SIDE - PRoW no. 2b (footpath) south of Wardle Rd



Fair Oak North Development Framework

2 16/03/2017 14:21 446982,121314

16/03/2017 14:09 446013,121227

16.7m AoD 1.7m

EYE LEVEL HORIZ. FoV CAMERA, LENS Canon 6d, 50mm

Canon 6d, 50mm

NOTES: - Viewpoint location plan- see Figure

DD159_PL06
- Display/print on facing A3 pages
- For more viewpoint information / baseline description- see Appendix 5 **Date:** 26/10/17



Viewpoint 1- RIGHT SIDE - Pitmore Road



Viewpoint 2- RIGHT SIDE - PRoW no. 2b (footpath) south of Wardle Rd



Fair Oak North Development Framework

NOTES:

- Viewpoint location plan- see Figure DD159_PL06 Display/print on facing A3 pages
- For more viewpoint information / baseline description- see Appendix 5

DD159_VP01_B

Date: 26/10/17



Viewpoint 3A- LEFT SIDE - PRoW no. 5 (footpath) north of Wardle Rd



Viewpoint 3B- LEFT SIDE -PRoW no. 5 (footpath) north of Wardle Rd



Project Name

Fair Oak North Development Framework

TIME OS GRID REF. 3 16/03/2017 14:29 447125,121495

ELEVATION EYE LEVEL HORIZ. FoV CAMERA, LENS

20.8m AoD 1.7m

140° + 140° Canon 6d, 50mm

NOTES:

- Viewpoint location plan- see Figure DD159_PL06
- Display/print on facing A3 pages
- For more viewpoint information / baseline description- see Appendix 5

DD159_VP02_A **Date:** 26/10/17



Viewpoint 3A- RIGHT SIDE- PRoW no. 5 (footpath) north of Wardle Rd



Viewpoint 3B- RIGHT SIDE- PRoW no. 5 (footpath) north of Wardle Rd



Highwood Land LLP

Project Name

Fair Oak North Development Framework

NOTES:


- Viewpoint location plan- see Figure DD159_PL06
- Display/print on facing A3 pages
- For more viewpoint information / baseline description- see Appendix 5

wing Number: DD159_VP02

Date: 26/10/17 Pa



Viewpoint 4- LEFT SIDE- Stoke Common Rd / Pendula Way



Viewpoint 5- LEFT SIDE- PRoW no. 21 (footpath) west of Leylands Business Park



Fair Oak North Development Framework

16/03/2017 15:13 447156,120230 17/03/2017 16:14 448258,121145

EYE LEVEL HORIZ. FoV CAMERA, LENS 31.6m AoD 1.7m

125°

Canon 6d, 50mm Canon 6d, 50mm

NOTES:

- Viewpoint location plan- see Figure DD159_PL06
- Display/print on facing A3 pages
- For more viewpoint information / baseline description- see Appendix 5

DD159_VP03_A **Date:** 26/10/17



Viewpoint 4- RIGHT SIDE- Stoke Common Rd / Pendula Way



Viewpoint 5- RIGHT SIDE - PRoW no. 21 (footpath) west of Nob's Crook



Highwood Land LLP

Project Nam

Fair Oak North Development Framework

NOTES:

- Viewpoint location plan- see Figure DD159_PL06
- Display/print on facing A3 pages
- For more viewpoint information / baseline description- see Appendix 5

wing Number: DD159_VP03_



Viewpoint 6- LEFT SIDE - PRoW no. 24 (footpath) south of Upperbarn Copse



Viewpoint 7- LEFT SIDE- PRoW no. 26 (footpath) east of Upperbarn Copse



Fair Oak North Development Framework

17/03/2017 15:20

448393,119935 17/03/2017 16:32 448449,120458

42.6m AoD 1.7m

EYE LEVEL HORIZ. FoV CAMERA, LENS Canon 6d, 50mm Canon 6d, 50mm NOTES:

- Viewpoint location plan- see Figure DD159_PL06

- Display/print on facing A3 pages - For more viewpoint information /

baseline description- see Appendix 5

Date: 26/10/17 Drawn by: MN Checked by: PD



Viewpoint 6- RIGHT SIDE - PRoW no. 24 (footpath) south of Upperbarn Copse



Viewpoint 7- RIGHT SIDE- PRoW no. 26 (footpath) east of Upperbarn Copse



Highwood Land LLP

Project Nam

Fair Oak North Development Framework

NOTES:

- Viewpoint location plan- see Figure DD159_PL06
- Display/print on facing A3 pages
- For more viewpoint information / baseline description- see Appendix 5

wing Number: DD159_VP04_

Date: 26/10/17

Checked by: PD



Viewpoint 8 - LEFT SIDE- Winchester Rd (B3354), Fisher's Pond



Viewpoint 9- LEFT SIDE - Winchester Rd (B3354), Crowdhill



Fair Oak North Development Framework

17/03/2017 16:54 449032,120021

Canon 6d, 50mm

Canon 6d, 50mm

NOTES:

- Viewpoint location plan- see Figure DD159_PL06

- Display/print on facing A3 pages - For more viewpoint information /

baseline description- see Appendix 5

Date: 26/10/17



Viewpoint 8 - RIGHT SIDE- Winchester Rd (B3354), Fisher's Pond



Viewpoint 9- RIGHT SIDE - Winchester Rd (B3354), Crowdhill



Highwood Land LLP

Project Name

Fair Oak North Development Framework

NOTES:

- Viewpoint location plan- see Figure DD159_PL06
- Display/print on facing A3 pages
- For more viewpoint information / baseline description- see Appendix 5

awing Number: DD159_VP05_I



Viewpoint 10 - LEFT SIDE- Fair Oak public open space



Viewpoint 11- LEFT SIDE- Fair Oak, Witt Rd



Fair Oak North Development Framework

16/03/2017 16:21 11 16/03/2017 16:29 449226,118997

449048,118703

EYE LEVEL HORIZ. FoV CAMERA, LENS 42m AoD

100°

Canon 6d, 50mm Canon 6d, 50mm NOTES:

- Viewpoint location plan- see Figure

DD159_PL06
- Display/print on facing A3 pages - For more viewpoint information /

baseline description- see Appendix 5

Date: 26/10/17

DD159_VP06_A



Viewpoint 10 - RIGHT SIDE- Fair Oak public open space



Viewpoint 11- RIGHT SIDE- Fair Oak, Witt Rd



Fair Oak North Development Framework

NOTES:

- Viewpoint location plan- see Figure DD159_PL06
 Display/print on facing A3 pages
- For more viewpoint information / baseline description- see Appendix 5

DD159_VP06_B

Date: 26/10/17 Drawn by: MN Checked by: PD



Viewpoint 12- LEFT SIDE- PRoW no. 23 (bridleway) south of Park Hills Wood



Viewpoint 13 - LEFT SIDE- PRoW no. 20 (footpath) - Hall Lands Lane



Fair Oak North Development Framework

12 17/03/2017 14:33

13 16/03/2017 16:54 450206,119346

EYE LEVEL HORIZ. FoV CAMERA, LENS

62.4m AoD 1.7m

Canon 6d, 50mm Canon 6d, 50mm NOTES:

- Viewpoint location plan- see Figure DD159_PL06

- Display/print on facing A3 pages - For more viewpoint information /

Drawn by: MN Checked by: baseline description- see Appendix 5



Viewpoint 12- RIGHT SIDE- PRoW no. 23 (bridleway) south of Park Hills Wood



Viewpoint 13 - RIGHT SIDE- PRoW no. 20 (footpath)- Hall Lands Lane



Fair Oak North Development Framework

NOTES:

- Viewpoint location plan- see Figure DD159_PL06
 Display/print on facing A3 pages
- For more viewpoint information / baseline description- see Appendix 5

Checked by: PD



Viewpoint 14 - LEFT SIDE - Stroudwood Lane



Viewpoint 15- LEFT SIDE - PRoW no. 18 (footpath) near Alma Lane



Fair Oak North Development Framework

16/03/2017 17:18 15 17/03/2017 12:18 451405,118528

EYE LEVEL HORIZ. FoV CAMERA, LENS Canon 6d, 50mm Canon 6d, 50mm NOTES:

- Viewpoint location plan- see Figure

DD159_PL06
- Display/print on facing A3 pages

- For more viewpoint information / baseline description- see Appendix 5

Checked by:



Viewpoint 14 - RIGHT SIDE - Stroudwood Lane



Viewpoint 15 - RIGHT SIDE - PRoW no. 18 (footpath) near Alma Lane



Highwood Land LLP

Proiect Nam

Fair Oak North Development Framework

NOTES:

- Viewpoint location plan- see Figure DD159_PL06
- Display/print on facing A3 pages
- For more viewpoint information / baseline description- see Appendix 5

awing Number: DD159_VP08



Viewpoint 16 - LEFT SIDE- Durley Hall Lane, Oakdale Farm



Viewpoint 17 - LEFT SIDE- Lower Upham



Fair Oak North Development Framework

16 17/03/2017 12:39

451765,118269 17 17/03/2017 11:30 452292,119571 46.9m AoD 1.7m

EYE LEVEL HORIZ. FoV CAMERA, LENS

Canon 6d, 50mm

Canon 6d, 50mm

- Viewpoint location plan- see Figure DD159_PL06
- Display/print on facing A3 pages

NOTES:

- For more viewpoint information /

baseline description- see Appendix 5

DD159_VP09_A

Date: 26/10/17 Drawn by: MN Checked by: PD



Viewpoint 16 - RIGHT SIDE- Durley Hall Lane, Oakdale Farm



Viewpoint 17 - RIGHT SIDE- Lower Upham



Fair Oak North Development Framework


NOTES:

- Viewpoint location plan- see Figure DD159_PL06
 Display/print on facing A3 pages
 For more viewpoint information / baseline description- see Appendix 5

Date: 26/10/17 Checked by: PD



Viewpoint 18 - LEFT SIDE- PRoW no. 15 (footpath) in Upham, Pilgrims' Trail



Viewpoint 18 - LEFT SIDE- Night View- PRoW no. 15 (footpath) in Upham, Pilgrims' Trail



Highwood Land LLP

Project Name

Fair Oak North Development Framework

18 17/03/2017 11:49 453655,120749 18N 20/10/2017 20:23 453655,120749

9 89.9m AoD 1.7m 9 89.9m AoD 1.7m

 EYE LEVEL
 HORIZ. FoV
 CAMERA, LENS

 1.7m
 150°
 Canon 6d, 50mm

 1.7m
 133°
 Canon 6d, 50mm

NOTES:

- Viewpoint location plan- see Figure DD159_PL06

- Display/print on facing A3 pages

- For more viewpoint information / baseline description - see Appendix 5 Drawing Number: DD159_VP10_A
Date: 26/10/17 Paper size:

Checked by: PD

Drawn by: MN



Viewpoint 18 - RIGHT SIDE- PRoW no. 15 (footpath) in Upham, Pilgrims' Trail



Viewpoint 18 - RIGHT SIDE- Night View- PRoW no. 15 (footpath) in Upham, Pilgrims' Trail



Highwood Land LLP

Proiect Name

Fair Oak North Development Framework

NOTES:

- Viewpoint location plan- see Figure DD159_PL06
- Display/print on facing A3 pages
- For more viewpoint information / baseline description- see Appendix 5

Drawing Number: DD159_VP10_B



Viewpoint 19 - LEFT SIDE- PRoW no. 32 (restricted byway) east of Sladford's Copse, Pilgrims' Trail



Viewpoint 20 - LEFT SIDE - PRoW no. 34. south of Sladford's Copse



Fair Oak North Development Framework

17/03/2017 11:04

452333,121350 20 17/03/2017 11:19 451925,121139 EYE LEVEL HORIZ. FoV CAMERA, LENS

62.3m AoD 1.7m

Canon 6d, 50mm Canon 6d, 50mm

NOTES:

- Viewpoint location plan- see Figure DD159_PL06

- Display/print on facing A3 pages - For more viewpoint information /

baseline description- see Appendix 5

Date: 26/10/17



Viewpoint 19 - RIGHT SIDE- PRoW no. 32 (restricted byway) east of Sladford's Copse, Pilgrims' Trail



Viewpoint 20 - RIGHT SIDE - PRoW no. 34. south of Sladford's Copse



Fair Oak North Development Framework

NOTES:

- Viewpoint location plan- see Figure DD159_PL06
- Display/print on facing A3 pages
- For more viewpoint information / baseline description- see Appendix 5

Date: 26/10/17 Drawn by: MN

Checked by: PD



Viewpoint 21 - LEFT SIDE- PRoW no. 26 (footpath) east of Upperbarn Copse looking east (additional viewpoint A requested by the EBC)



Viewpoint 22 - LEFT SIDE - PRoW no. 730 (footpath) adjacent to Stoke Park Wood (additional viewpoint B requested by the EBC)



Fair Oak North Development Framework

21 14/10/2017 16:16 448412,120511 22 25/04/2017 13:17 448143,119635

45.6m AoD 1.7m

EYE LEVEL HORIZ. FoV CAMERA, LENS Canon 6d, 50mm Canon 6d, 50mm

NOTES:

- Viewpoint location plan- see Figure DD159_PL06

- Display/print on facing A3 pages - For more viewpoint information /

baseline description- see Appendix 5

Date: 26/10/17



Viewpoint 21 - RIGHT SIDE - PRoW no. 26 (footpath) east of Upperbarn Copse looking east (additional viewpoint A requested by the EBC)



Viewpoint 22 - RIGHT SIDE - PRoW no. 730 (footpath) adjacent to Stoke Park Wood (additional viewpoint B requested by the EBC)



Highwood Land LLP

Project Nam

Fair Oak North Development Framework

NOTES:

- Viewpoint location plan- see Figure DD159_PL06
- Display/print on facing A3 pages
- For more viewpoint information / baseline description- see Appendix 5

ving Number: DD159_VP12



Viewpoint 23 - LEFT SIDE- PRoW no. 23 (bridleway) south of Park Hills Woods and west of Jamesmead Farm (additional viewpoint C requested by the EBC)



Viewpoint 24 - LEFT SIDE - PRoW no. 23 (bridleway) south of Park Hills Woods and north of Hall Lands copse (additional viewpoint D requested by the EBC)



Fair Oak North Development Framework

23 17/03/2017 16:02 24 17/03/2017 15:48 450135,119596

449336,119757

59.4m AoD 1.7m

EYE LEVEL HORIZ. FoV CAMERA, LENS Canon 6d, 50mm Canon 6d, 50mm

NOTES:

- Viewpoint location plan- see Figure DD159_PL06

- Display/print on facing A3 pages - For more viewpoint information /

baseline description- see Appendix 5

Date: 26/10/17



Viewpoint 23 - RIGHT SIDE - PRoW no. 23 (bridleway) south of Park Hills Woods and west of Jamesmead Farm (additional viewpoint C requested by the EBC)



Viewpoint 24 - RIGHT SIDE- PRoW no. 23 (bridleway) south of Park Hills Woods and north of Halls Lands copse (additional viewpoint D requested by the EBC)



Highwood Land LLP

Project Name

Fair Oak North Development Framework

NOTES:

- Viewpoint location plan- see Figure DD159_PL06
- Display/print on facing A3 pages
- For more viewpoint information / baseline description- see Appendix 5

ving Number: DD159_VP13_B

Date: 26/10/17 Paper size:

Drawn by: MN Checked by:



Viewpoint 25 - LEFT SIDE - PRoW no. 17 (footpath) running through the East Horton golf course (additional viewpoint E requested by the EBC)



Viewpoint 26 - LEFT SIDE - PRoW no. 23 (bridleway) near Lea Cottage (additional viewpoint requested A by the WCC)



Fair Oak North Development Framework

25 14/10/2017 13:04 451059,118688 26 14/10/2017 14:49 451372,120141

43.3m AoD 1.7m

EYE LEVEL HORIZ. FoV CAMERA, LENS Canon 6d, 50mm Canon 6d, 50mm NOTES:

- Viewpoint location plan- see Figure DD159_PL06

- Display/print on facing A3 pages - For more viewpoint information /

baseline description- see Appendix 5

Date: 26/10/17



Viewpoint 25 - RIGHT SIDE - PRoW no. 17 (footpath) running through the East Horton golf course (additional viewpoint E requested by the EBC)



Viewpoint 26 - RIGHT SIDE- PRoW no. 23 (bridleway) near Lea Cottage (additional viewpoint A requested by the WCC)



Highwood Land LLP

Project Name

Fair Oak North Development Framework

NOTES:

- Viewpoint location plan- see Figure DD159_PL06
- Display/print on facing A3 pages
- For more viewpoint information / baseline description- see Appendix 5

ving Number: DD159_VP14

vn bv: MN Checked by: PD



Viewpoint 27 - LEFT SIDE - PRoW no. 17 (footpath) crossing Greenwood Lane (additional viewpoint requested B by the WCC)



Viewpoint 28 - LEFT SIDE - Portsmouth Road / Hurst Lane (additional viewpoint C requested by the WCC)



Highwood Land LLP

Project Name

Fair Oak North Development Framework

 VP No.
 DATE
 TIME
 OS GRID REF.

 27
 17/03/2017
 13:49
 451171,117892

 28
 14/10/2017
 15:27
 451048,120624

ELEVATIONEYE LEVELHORIZ. FoVCAMERA, LENS56.2m AoD1.7m150°Canon 6d, 50mm36m AoD1.7m170°Canon 6d, 50mm

NOTES:

 Viewpoint location plan- see Figure DD159_PL06

- Display/print on facing A3 pages
- For more viewpoint information /

baseline description- see Appendix 5



Viewpoint 27 - RIGHT SIDE - PRoW no. 17 (footpath) crossing Greenwood Lane (additional viewpoint B requested B by the WCC)



Viewpoint 28 - RIGHT SIDE - Portsmouth Road / Hurst Lane (additional viewpoint C requested by the WCC)



Highwood Land LLP

Project Nam

Fair Oak North Development Framework

NOTES:

- Viewpoint location plan- see Figure DD159_PL06
- Display/print on facing A3 pages
- For more viewpoint information / baseline description- see Appendix 5

ving Number: DD159_VP15

y: MN Checked by: PD



Viewpoint 29 - LEFT SIDE - Church Lane (additional viewpoint D requested by the WCC)



Viewpoint 30 - LEFT SIDE - PRoW no. 21 (footpath) east of Bishopstoke Road towards Leyland's Farm (additional viewpoint E requested by the WCC)



Highwood Land LLP Fair Oak North Development Framework

29 14/10/2017 17:12 447779,121514 30 14/10/2017 17:28 447473,121110

EYE LEVEL HORIZ. FoV CAMERA, LENS Canon 6d, 50mm Canon 6d, 50mm 26.5m AoD 1.7m

NOTES:

- Viewpoint location plan- see Figure DD159_PL06

- Display/print on facing A3 pages - For more viewpoint information /

baseline description- see Appendix 5

Drawn by: MN

Checked by:



Viewpoint 29 - RIGHT SIDE - Church Lane (additional viewpoint D requested by the WCC)



Viewpoint 30 - RIGHT SIDE - PRoW no. 21 (footpath) east of Bishopstoke Road towards Leyland's Farm (additional viewpoint E requested by the WCC)



Highwood Land LLP

Project Name

Fair Oak North Development Framework

NOTES:

- Viewpoint location plan- see Figure DD159_PL06
- Display/print on facing A3 pages
- For more viewpoint information / baseline description- see Appendix 5

wing Number: DD159_VP16_



Viewpoint 31 - LEFT SIDE - PRoW no. 4 (footpath) connecting Bishopstoke Road and Lordswood (additional viewpoint F requested by the WCC)



Viewpoint 32 - LEFT SIDE - PRoW no. 1 (footpath) near Bugle Farm (additional viewpoint G requested by the WCC)



Fair Oak North Development Framework

31 14/10/2017 17:32 447445,121131 32 14/10/2017 14:15 446899,121727

EYE LEVEL HORIZ. FoV CAMERA, LENS Canon 6d, 50mm Canon 6d, 50mm NOTES:

- Viewpoint location plan- see Figure DD159_PL06

- Display/print on facing A3 pages - For more viewpoint information /

baseline description- see Appendix 5

Drawn by: MN



Viewpoint 31 - RIGHT SIDE - PRoW no. 4 (footpath) connecting Bishopstoke Road and Lordswood (additional viewpoint F requested by the WCC)



Viewpoint 32 - RIGHT SIDE - PRoW no. 1 (footpath) near Bugle Farm (additional viewpoint G requested by the WCC)



Highwood Land LLP

Project Nam

Fair Oak North Development Framework

NOTES:


- Viewpoint location plan- see Figure DD159_PL06
- Display/print on facing A3 pages
- For more viewpoint information / baseline description- see Appendix 5

wing Number: DD159_VP1/_

26/10/17 Paper size:



Viewpoint 33 - LEFT SIDE - Itchen Way, PRoW no. 1 (footpath) north of Highbridge Road (additional viewpoint H requested by the WCC)



Viewpoint 34 - LEFT SIDE- PRoW no. 20 near Thompson's Lane



Fair Oak North Development Framework

33 14/10/2017 13:48 446216,121248 34 17/10/2017 16:32 450306,121414

EYE LEVEL HORIZ. FoV CAMERA, LENS 47.7m AoD 1.7m

Canon 6d, 50mm Canon 6d, 50mm NOTES:

- Viewpoint location plan- see Figure DD159_PL06

- Display/print on facing A3 pages

- For more viewpoint information / baseline description- see Appendix 5 **Date:** 26/10/17



Viewpoint 33 - RIGHT SIDE- Itchen Way, PRoW no. 1 (footpath) north of Highbridge Road (additional viewpoint H requested by the WCC)



Viewpoint 34 - RIGHT SIDE - PRoW no. 20 near Thompson's Lane



Highwood Land LLP

Proiect Nam

Fair Oak North Development Framework

NOTES:

- Viewpoint location plan- see Figure DD159_PL06
- Display/print on facing A3 pages
- For more viewpoint information / baseline description- see Appendix 5

awing Number: DD159_VP1



Viewpoint 35 - LEFT SIDE - PRoW no. 52 (restricted byway) near Popes Lane



Viewpoint 36 - LEFT SIDE- Allan King Way, PRoW no. 16 (footpath), Pilgrims' Trail



Fair Oak North Development Framework

35 17/10/2017 16:55 452185,120125 36 17/10/2017 14:11 453616,120192

70.7m AoD 1.7m

140°

EYE LEVEL HORIZ. FoV CAMERA, LENS Canon 6d, 50mm

Canon 6d, 50mm

NOTES: - Viewpoint location plan- see Figure

DD159_PL06
- Display/print on facing A3 pages

- For more viewpoint information / baseline description- see Appendix 5

DD159_VP19_A **Date:** 26/10/17

Checked by: PD

Drawn by: MN



Viewpoint 35 - RIGHT SIDE- PRoW no. 52 (restricted byway) near Popes Lane



Viewpoint 36 - RIGHT SIDE - Allan King Way, PRoW no. 16 (footpath), Pilgrims' Trail



Highwood Land LLP

Project Nam

Fair Oak North Development Framework


NOTES:

- Viewpoint location plan- see Figure DD159_PL06
- Display/print on facing A3 pages
- For more viewpoint information / baseline description- see Appendix 5

wing Number: DD159_VP19_B



Viewpoint 37 - LEFT SIDE - Greenhill Lane, PRoW no. 25 (bridleway)



Viewpoint 37 - LEFT SIDE - Night View- Greenhill Lane, PRoW no. 25 (bridleway)



Fair Oak North Development Framework

37 17/10/2017 14:37 452938,122321

37N 20/10/2017 20:27 452938,122321

ELEVATION EYE LEVEL HORIZ. FoV CAMERA, LENS 110.8m AoD 1.7m

160° 160 ° 110.8m AoD 1.7m

Canon 6d, 50mm Canon 6d, 50mm NOTES:

- Viewpoint location plan- see Figure DD159_PL06

- Display/print on facing A3 pages

Drawing Number: Date: 26/10/17

Drawn by: MN


DD159_VP20_A

Checked by: PD

- For more viewpoint information / baseline description- see Appendix 5



Viewpoint 37 - RIGHT SIDE- Greenhill Lane, PRoW no. 25 (bridleway)



Viewpoint 37 - RIGHT SIDE- Night View- Greenhill Lane, PRoW no. 25 (bridleway)



Highwood Land LLP

Project Name

Fair Oak North Development Framework

NOTES:

- Viewpoint location plan- see Figure DD159_PL06
- Display/print on facing A3 pages
- For more viewpoint information / baseline description- see Appendix 5

Drawing Number: DD159_VP20_B



Viewpoint 38 - LEFT SIDE- PRoW no. 30 (footpath), Pilgrims' Trail



Viewpoint 39 - LEFT SIDE - Watley Lane, PRoW no. 22 (bridleway)



Fair Oak North Development Framework

38 17/10/2017 15:29 451932,122956 39 17/10/2017 16:03 449718,123054

EYE LEVEL HORIZ. FoV CAMERA, LENS 81.6m AoD 1.7m

Canon 6d, 50mm Canon 6d, 50mm NOTES:

- Viewpoint location plan- see Figure DD159_PL06

- Display/print on facing A3 pages - For more viewpoint information /

baseline description- see Appendix 5

DD159_VP21_A **Date:** 26/10/17



Viewpoint 38 - RIGHT SIDE - PRoW no. 30 (footpath), Pilgrims' Trail



Viewpoint 39 - RIGHT SIDE- Watley Lane, PRoW no. 22 (bridleway)



Highwood Land LLP

Project Name

Fair Oak North Development Framework

NOTES:

- Viewpoint location plan- see Figure DD159_PL06
- Display/print on facing A3 pages
- For more viewpoint information / baseline description- see Appendix 5

awing Number: DD159_VP21_B

Drawn by: MN

Date: 26/10/17 **Paper size**

Checked by: PD