



3km Study Area







Furzehall Farm, Wickham Road, Fareham, Hampshire, PO16 7JH
Tel: 01329 279067
Email: info@deacondesign.co.uk
www.deacondesign.co.uk

Client

Highwood Land LLP

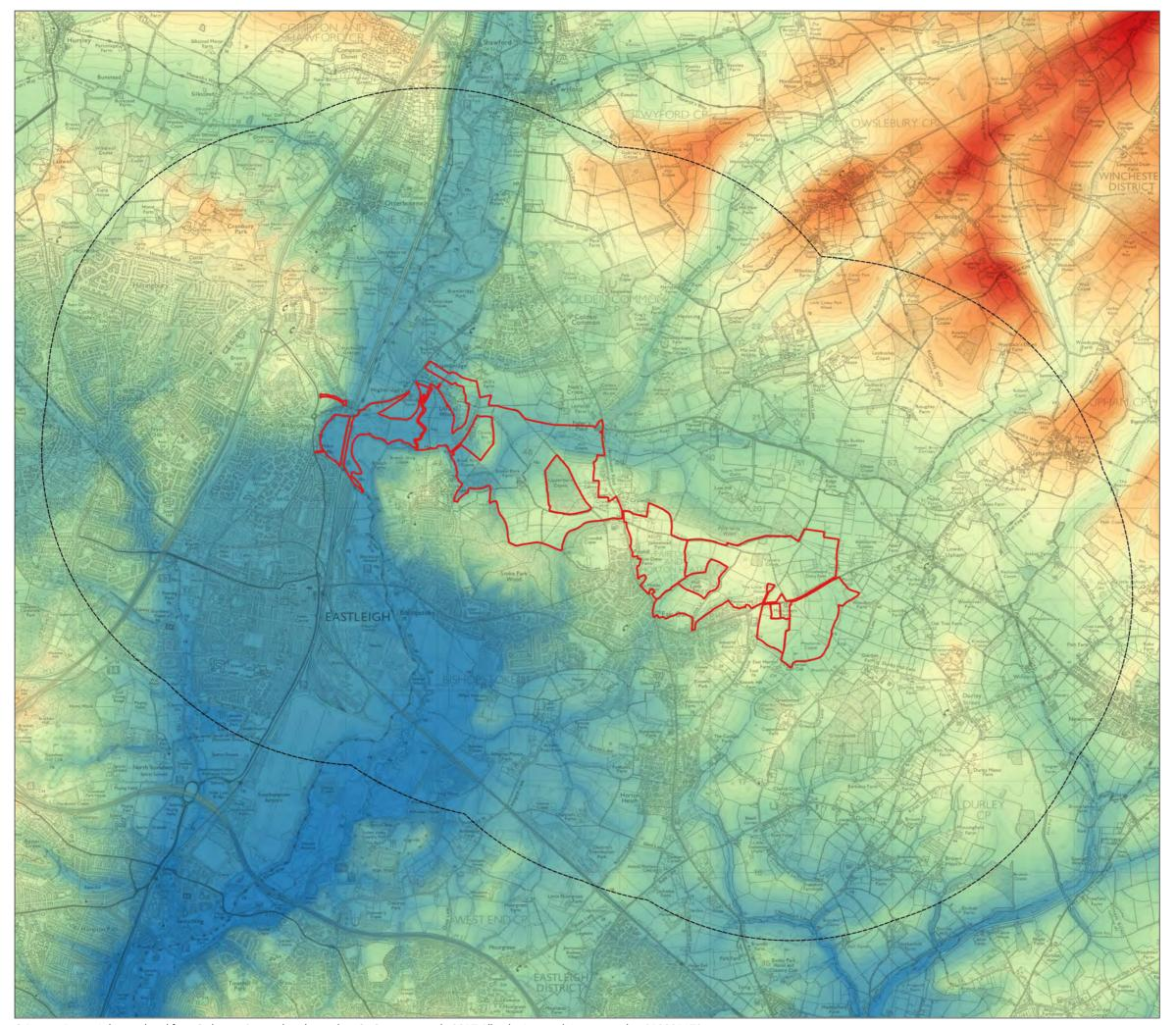
Project Name

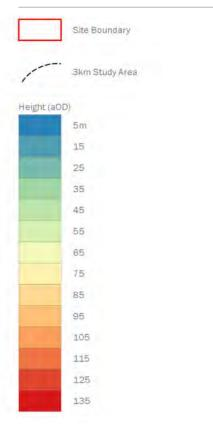
Fair Oak North Development Framework

Drawing Title

Site Context

Drawing Number: DD159_PL1











Furzehall Farm, Wickham Road, Fareham, Hampshire, PO16 7JH
Tel: 01329 279067
Email: info@deacondesign.co.uk
www.deacondesign.co.uk

Client

Highwood Land LLP

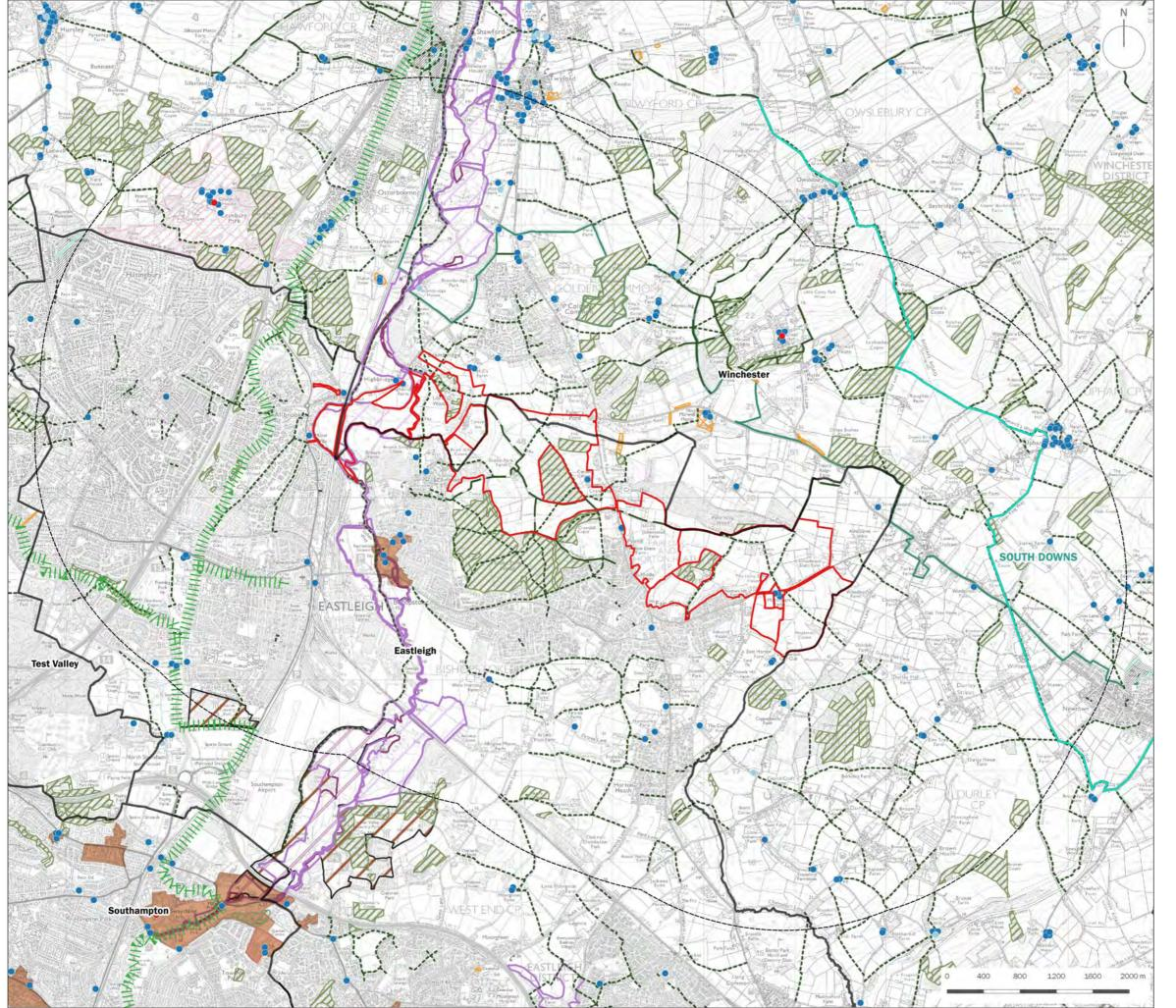
Project Name

Fair Oak North Development Framework

Drawing Title

Topography

Drawing Number: DD 159_PL2





Approximate Site Boundary

South Downs National Park

3km Study Area

Nature Conservation Designations (NCD)

International NCD (SAC)

National NCD (SSSI)

Local NCD (LNR)

Ancient Woodland Inventory

Conservation Areas

Historic Parks and Gardens

Scheduled Monuments

Grade II*

Long Distance Routes

Furzehall Farm, Wickham Road, Fareham, Hampshire, PO16 7JH Tel: 01329 279067 Email: info@deacondesign.co.uk

Fair Oak North Development Framework

Landscape Designations

Heritage Designations

Listed Buildings

Other Designations
----- Footpath any

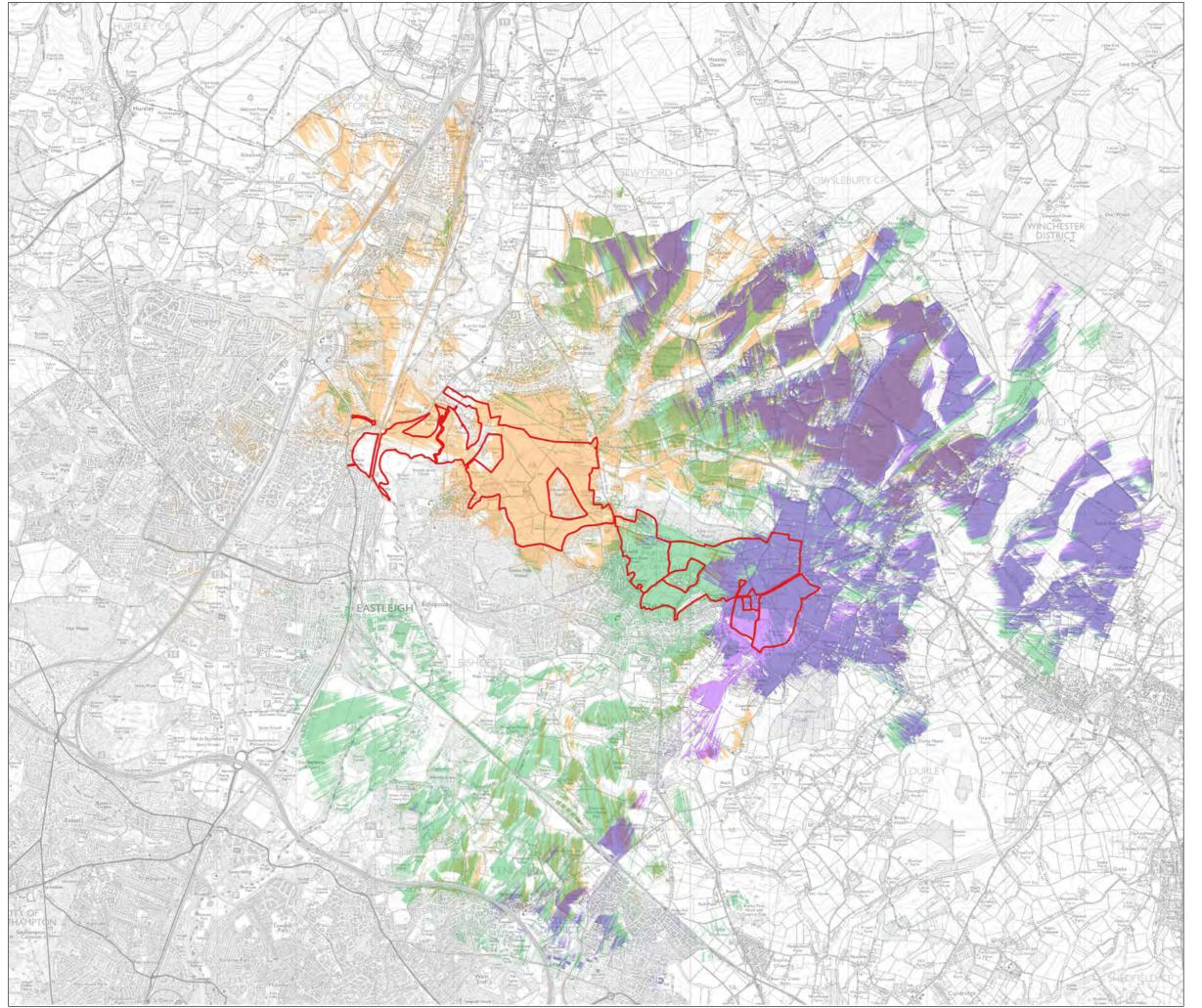
- Bridleway any

www.deacondesign.co.uk

Highwood Land LLP

Client

Local Authority District Boundaries



Note: The ZTV has been run to 5Km radius using Environmental Agency Light Detection and Ranging (LiDAR) data at 1 m resolution for a typical building height of 9m.



Area 1 - Stoke Park



Area 2 - Fair Oak North / Western Parcel



Area 3 - Fair Oak North / Eastern parcel

800 1200 1600 2000 m





Furzehall Farm, Wickham Road, Fareham, Hampshire, PO16 7JH
Tel: 01329 279067
Email: info@deacondesign.co.uk
www.deacondesign.co.uk

Highwood Land LLP

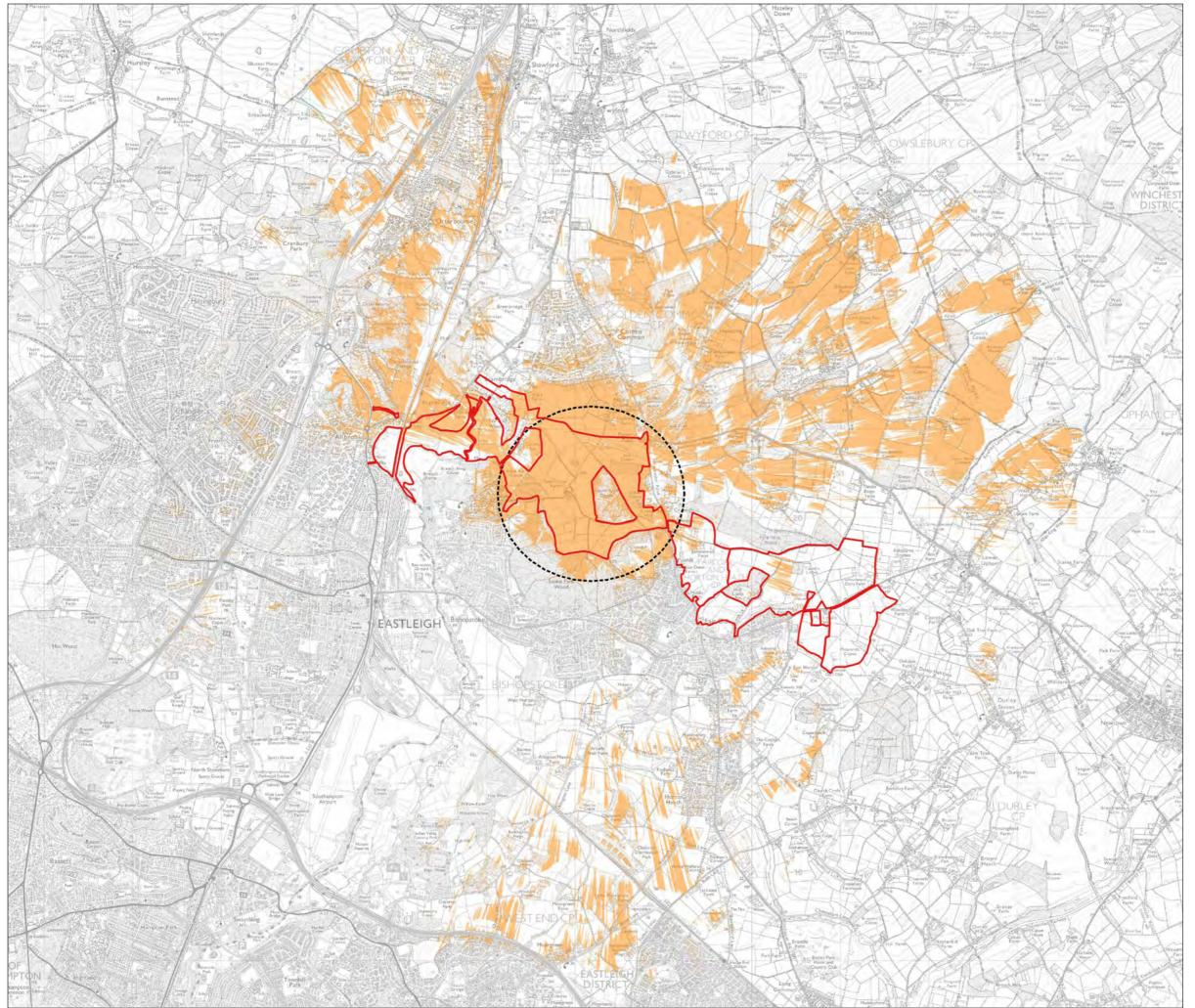
Fair Oak North Development Framework

Drawing Title

Zone of Theoretical Visibilty with LiDAR Combined Areas

Drawing Number: DD159_PL4

© Deacon Design Ltd Reproduced from Ordnance Survey digital map data © Crown copyright 2017 All rights Reserved. Licence number 010001673



Note: The ZTV has been run to 5Km radius using Environmental Agency Light Detection and Ranging (LiDAR) data at 1m resolution for a typical building height of 9m.







Furzehall Farm, Wickham Road, Fareham, Hampshire, PO16 7JH
Tel: 01329 279067
Email: info@deacondesign.co.uk
www.deacondesign.co.uk

Client

Highwood Land LLP

Project Name

Fair Oak North Development Framework

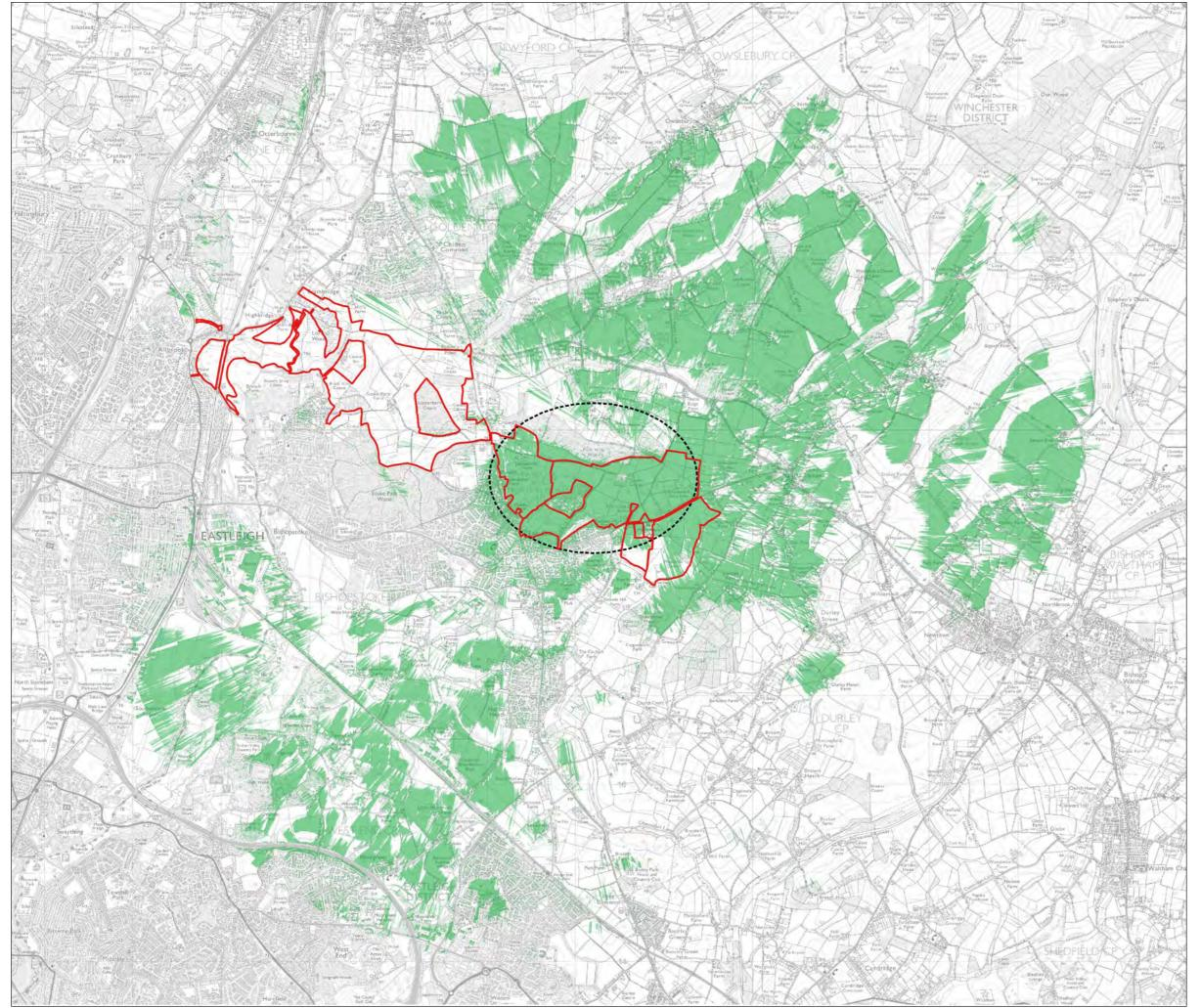
Drawing Title

Zone of Theoretical Visibility with LiDAR

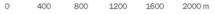
Area 1 - Stoke Park

Drawing Number: DD159_PL4A

© Deacon Design Ltd Reproduced from Ordnance Survey digital map data © Crown copyright 2017 All rights Reserved. Licence number 010001673



Note: The ZTV has been run to 5Km radius using Environmental Agency Light Detection and Ranging (LiDAR) data at 1m resolution for a typical building height of 9m.







Furzehall Farm, Wickham Road, Fareham, Hampshire, PO16 7JH
Tel: 01329 279067
Email: info@deacondesign.co.uk
www.deacondesign.co.uk

Highwood Land LLP

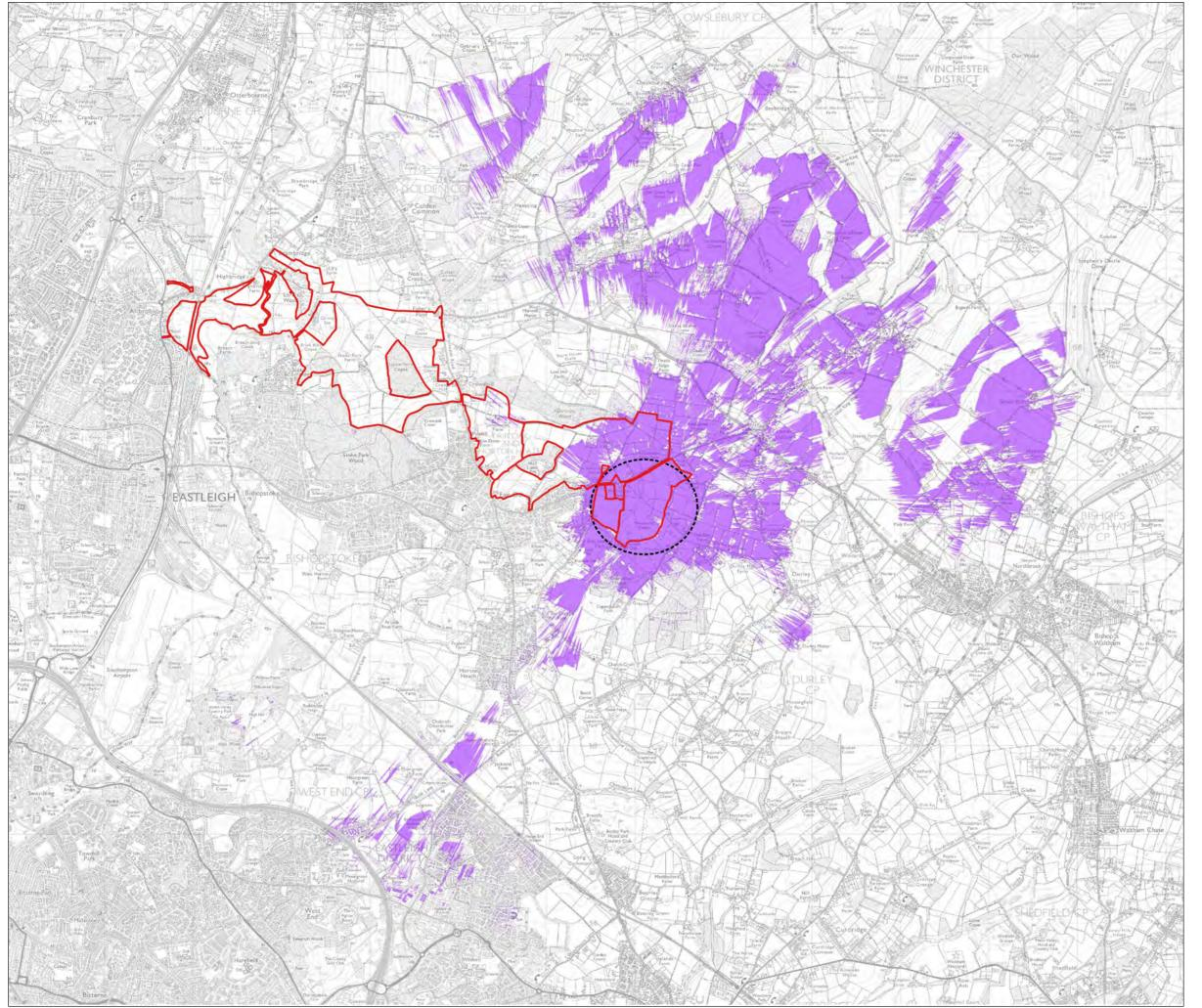
Fair Oak North Development Framework

Drawing Title

Zone of Theoretical Visibility with LiDAR Area 2 - Fair Oak North / Western Parcel

Drawing Number: DD159_PL4B

© Deacon Design Ltd Reproduced from Ordnance Survey digital map data © Crown copyright 2017 All rights Reserved. Licence number 010001673



© Deacon Design Ltd Reproduced from Ordnance Survey digital map data © Crown copyright 2017 All rights Reserved. Licence number 010001673

Note: The ZTV has been run to 5Km radius using Environmental Agency Light Detection and Ranging (LiDAR) data at 1m resolution for a typical building height of 9m.







Furzehall Farm, Wickham Road, Fareham, Hampshire, PO16 7JH
Tel: 01329 279067
Email: info@deacondesign.co.uk
www.deacondesign.co.uk

Highwood Land LLP

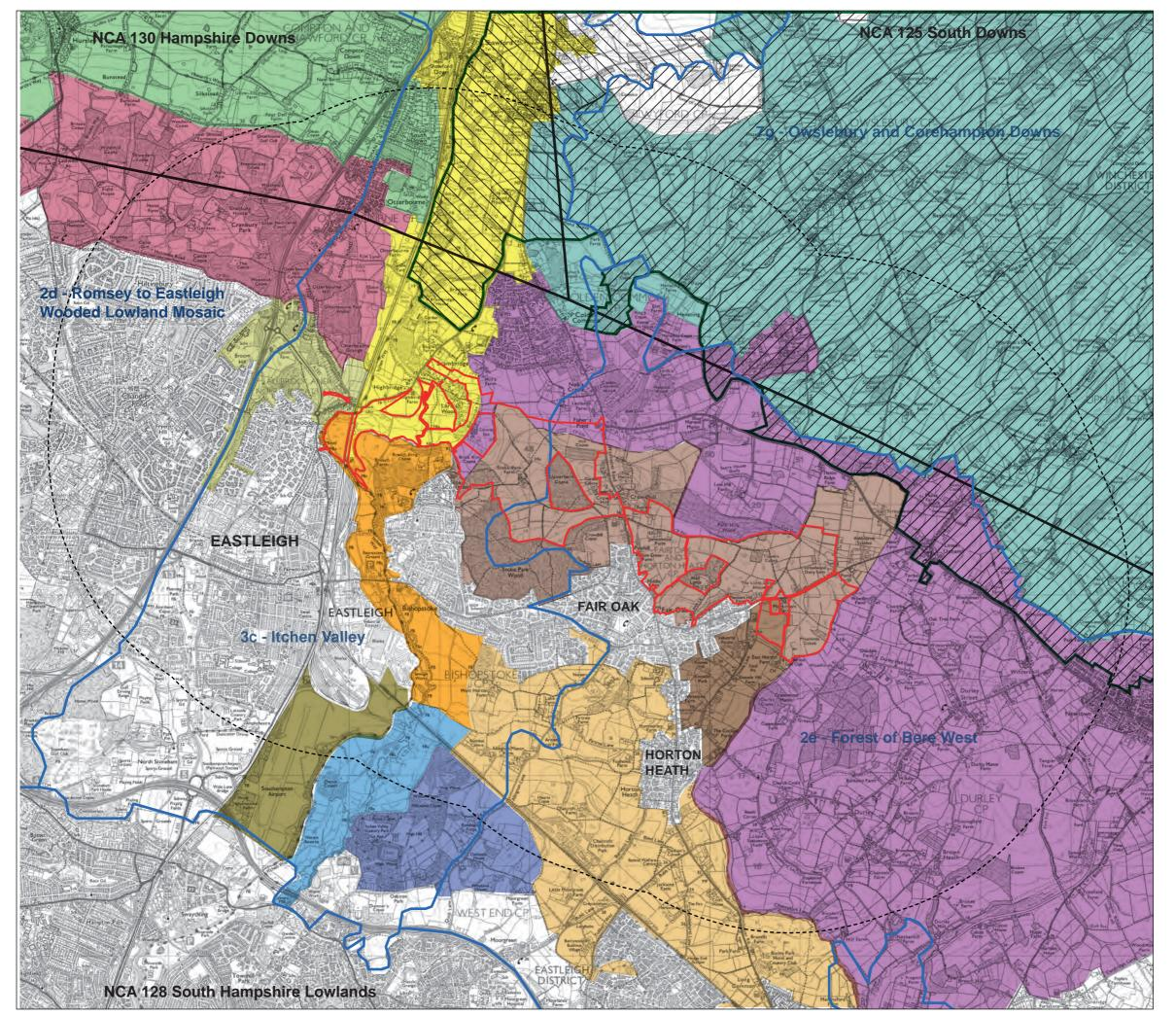
Project Name

Fair Oak North Development Framework

Drawing Title

Zone of Theoretical Visibility with LiDAR Area 3 - Fair Oak North / Eastern Parcel

Drawing Number: DD 159_PL4C











Furzehall Farm, Wickham Road, Fareham, Hampshire, PO16 7JH Tel: 01329 279067 Email: info@deacondesign.co.uk

Email: into@deacondesign.co.uk www.deacondesign.co.uk

Client

Highwood Land LLP

Project Name

Fair Oak North Development Framework

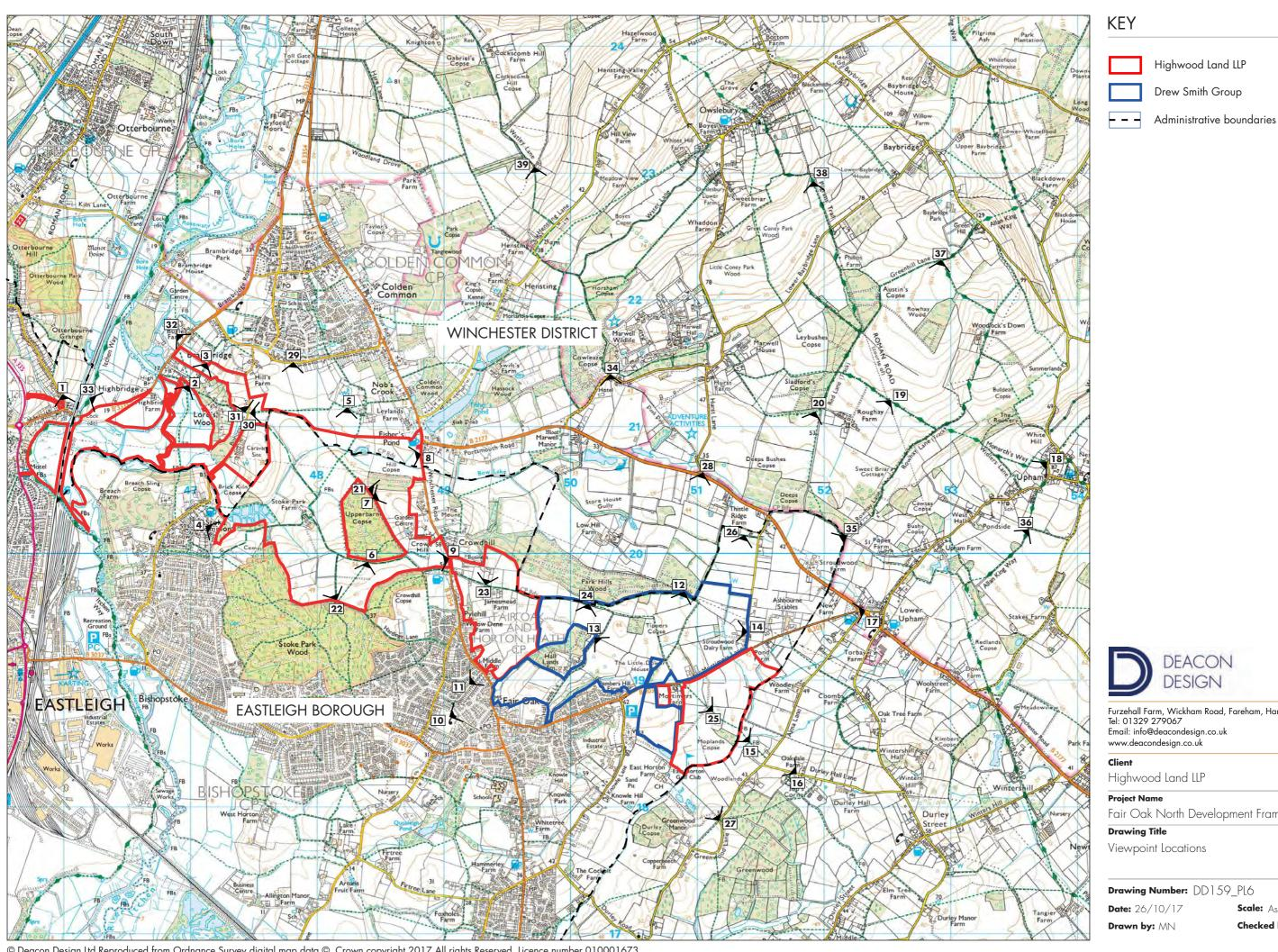
Drawing Title

Landscape Character

Drawing Number: DD159_PL5

Date: 26/10/17 Scale: As Shown

Drawn by: MN Checked by: PD









Furzehall Farm, Wickham Road, Fareham, Hampshire, PO16 7JH Tel: 01329 279067 Email: info@deacondesign.co.uk

www.deacondesign.co.uk

Highwood Land LLP

Fair Oak North Development Framework

Viewpoint Locations

Drawing Number: DD 159_PL6

Scale: As Shown Checked by: PD