

# VALIDATION CRITERIA GUIDANCE

This document has been put together to provide guidance on the level of information required to validate most householder and basic planning applications. For the full validation list for non-householder developments please see local list for validation of planning applications.

### **Minimum Check list:**

☐ Completed application form including ownership certificate (available from https://www.planningportal.co.uk/)
□ Planning application fee
☐ Location plan
☐ Site plan
☐ Existing floor plans & elevations
☐ Proposed floor plans & elevations
☐ Proposed & existing roof plans
☐ Section drawing with existing and finished floor levels (if proposal involves a change in levels or the site is sloping)

Eastleigh Borough Council encourage the submission of all planning applications electronically via the: THE PLANNING PORTAL - https://www.planningportal.co.uk/



FOR ANY PLANNING RELATED QUERIES PLEASE CONTACT US

**TELEPHONE: 023 8068 8000** 

EMAIL: planning@eastleigh.gov.uk

### **APPLICATION FORM**



Householder application form (example showing front page only).

Householder Application for Planning Permission for works or extension to a dwelling.

Town and Country Planning Act 1990

You can complete and submit this form electronically via the Planning Portal by visiting www.planningportal.gov.uk/apply

Publication of applications on planning authority websites

Please note that the information provided on this application form and in supporting documents may be published on the Authority's website. If you require any further clarification, please contact the Authority's planning department.

Please complete using block capitals and black ink.

It is important that you read the accompanying guidance notes as incorrect completion will delay the processing of your application.

Applicant Name and Address	2. Agent Name and Address			
Title: First name:	Title: First name:			
Last name:	Last name:			
Company (optional):	Company (optional):			
Unit: House House suffix:	Unit: House number: House suffix:			
House name:	House name:			
Address 1: Address 1:				
Address 2:	Address 2:			
Address 3:	Address 3:			
Town:	Town:			
County:	County:			
Country:				
Postcode:	Postcode:			
3. Description of Proposed Works				
Please describe the proposed works:				

SDate:: 2015-04-02 #5 SRevision: 6149

All application forms available from: https://www.planningportal.co.uk/

Application form with one completed ownership certificate

Certificate A - Sole owner of the application site outlined in red

11. Ownership Certificates and Agricultural Land Declaration			
One Certificate A, B, C, or D, must be completed with this application form			
CERTIFICATE OF OWNERSHIP - CERTIFICATE A			
Town and Country Planning (Development Management Procedure) (England) Order 2015 Certificate under Article 14 I certify/The applicant certifies that on the day 21 days before the date of this application nobody except myself/ the applicant was the owner? of any part of the land or building to which the application relates and that none of the land to which the application relates is, or is part of, an agricultural holding**			
NOTE: You should sign Certificate B, C or D, as appropriate, if you are the sole owner of the land or building to which the application relates but the land is, or is part of, an agricultural holding.			
* "owner" is a person with a freehold interest or leasehold interest with at least 7 years left to run. ** "agricultural holding" has the meaning given by reference to the definition of "agricultural tenant" in section 65(8) of the Act.			
Signed - Applicant:  Or signed - Agent:  Date (DD/MM/YYYY):			

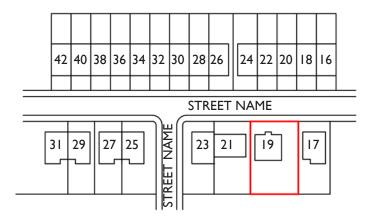
# Certificate B - Notice has been served on the owner of the application site outlined in red

CERTIFICATE OF OWNERSHIP - CERTIFICATE B

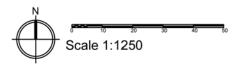
Town and Country Planning (Development Management Procedure) (England) Order 2015 Certificate under Article 14

I certify/ The applicant certifies that I ha 21 days before the date of this applicati application relates. * "owner" is a person with a freehold inte	ve/the applicant has given the requisite notice to everyone elson, was the owner* and/or agricultural tenant** of any part of orest or leasehold interest with at least 7 years left to run. given in section 65(8) of the Town and Countify Planning Act 19	e (as listed below) who, on the day f the land or building to which this
Name of Owner / Agricultural Tenant	Address	Date Notice Served
Signed - Applicant:	Or signed - Agent:	Date (DD/MM/YYYY):

Certificate C & D - The owner of the application site is not known



### **LOCATION PLAN**

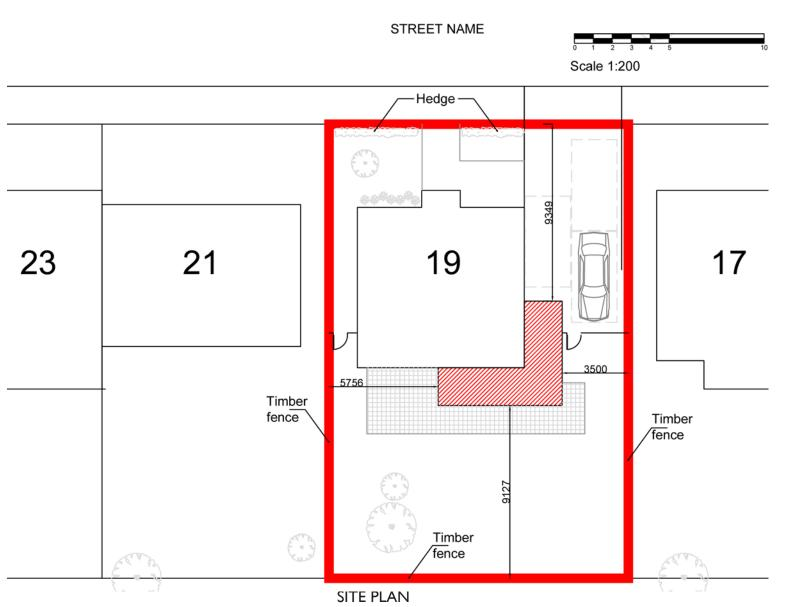




### **LOCATION PLAN**

- Show named roads
- Metric scale 1:1250 or 1:2500
- Show buildings on adjoining land to application site
- Site clearly outlined in red, including all land necessary to carry out work i.e Access to site from public highway.
- Any land in applicant ownership close or adjoining outlined in blue.
- Scale bar & north arrow



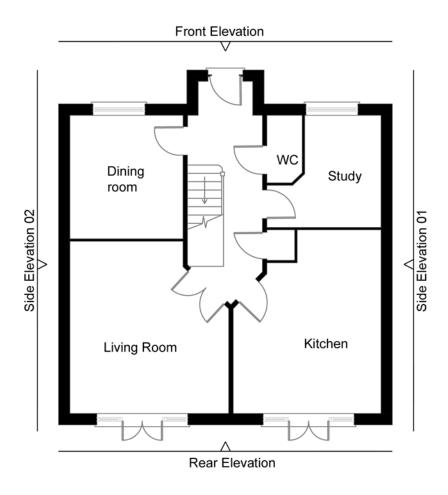


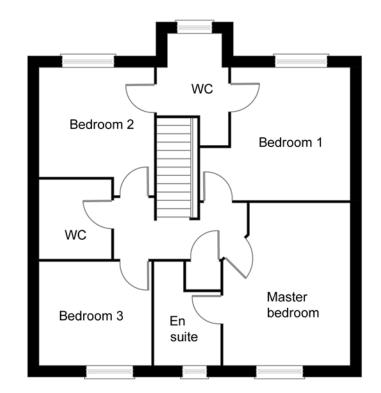
### **SITE PLAN**

- Show named roads
- Metric scale 1:200 or 1:500
- Show all buildings, roads and footpaths adjoining the site, including access arrangement.
- Position of all trees on site & adjacent land.
- On-site car parking arrangements.
- Car Parking Standards
  - Up to 3 bedroom house -
  - 2 parking spaces
  - 4 or more bedroom house 3 parking spaces
- Boundary treatment.
- Scale bar & north arrow

### **EXISTING**

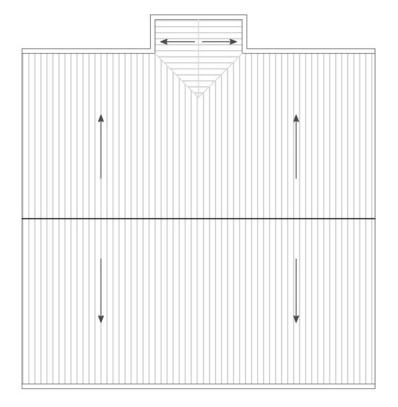






**GROUND FLOOR PLAN** 

FIRST FLOOR PLAN







Scale 1:100

# EASTLEIGH BOROUGH COUNCIL

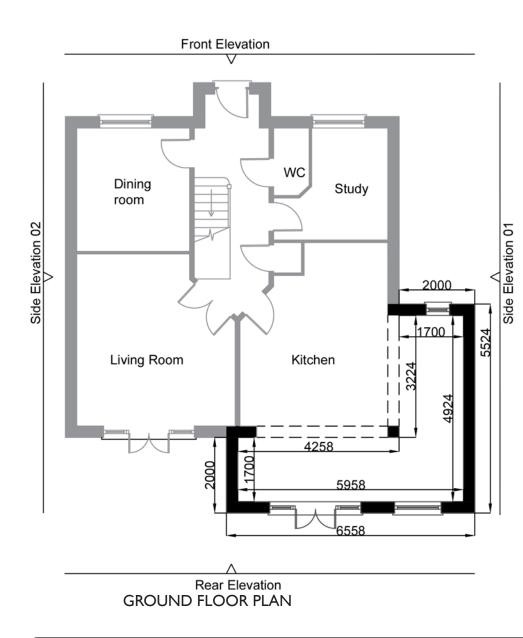
# **EXISTING FLOOR PLANS**

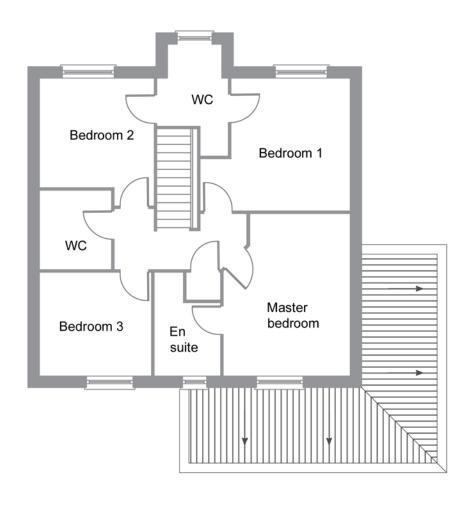
- Metric scale 1:50 or 1:100
- General layout of building.
- Existing roof Plan.
- Scale bar.

**ROOF PLAN** 

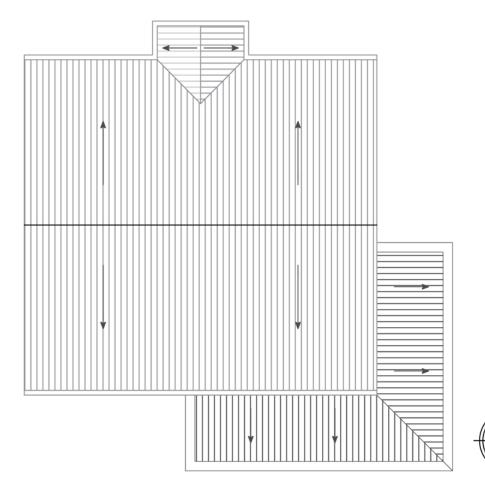
### **PROPOSED**







FIRST FLOOR PLAN





Scale 1:100



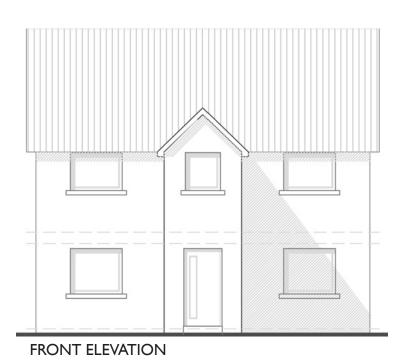
# **PROPOSED FLOOR PLANS**

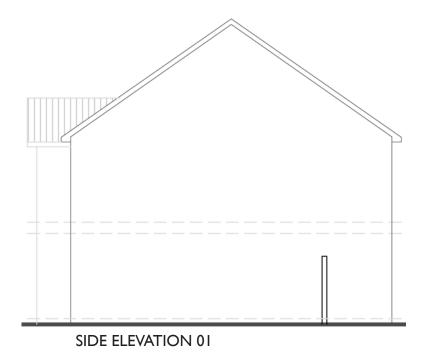
- Metric scale 1:50 or 1:100
- General layout of building.
- Proposed development to be easily identifiable.
- Proposed Roof plan.
- Scale bar.

**ROOF PLAN** 

### **EXISTING**



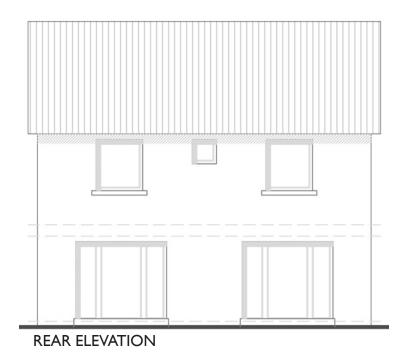


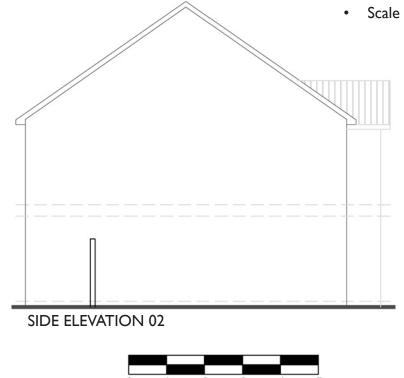




# **EXISTING ELEVATIONS**

- Metric scale 1:50 or 1:100
- General layout of building.
- Scale bar.



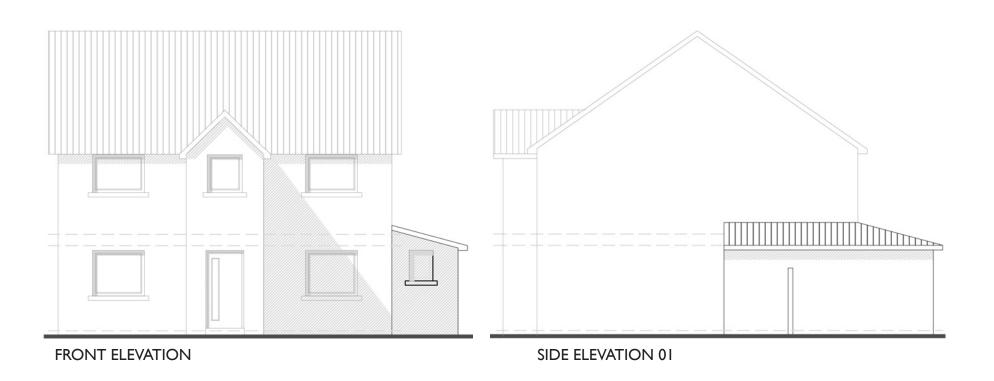




Scale 1:100

### **PROPOSED**

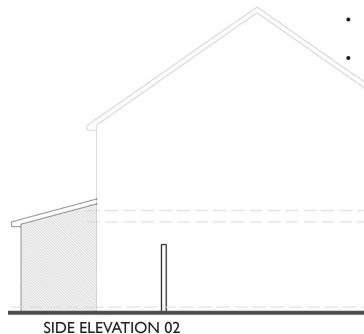




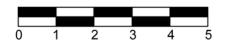


# **PROPOSED ELEVATIONS**

- Metric scale 1:50 or 1:100
- General layout of building.
- Proposed development.
- Scale bar.







Scale 1:100