

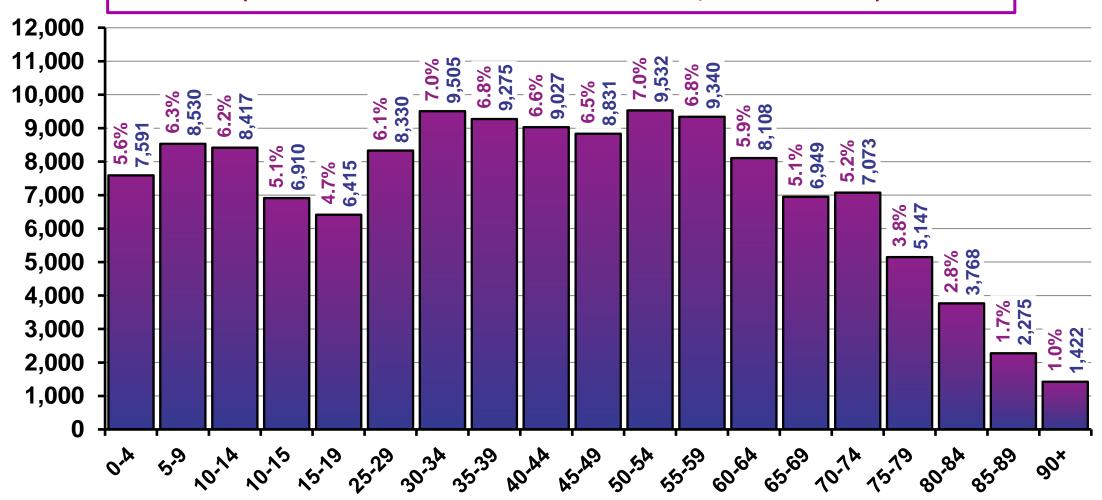
census 2021



- 2 Eastleigh Borough -

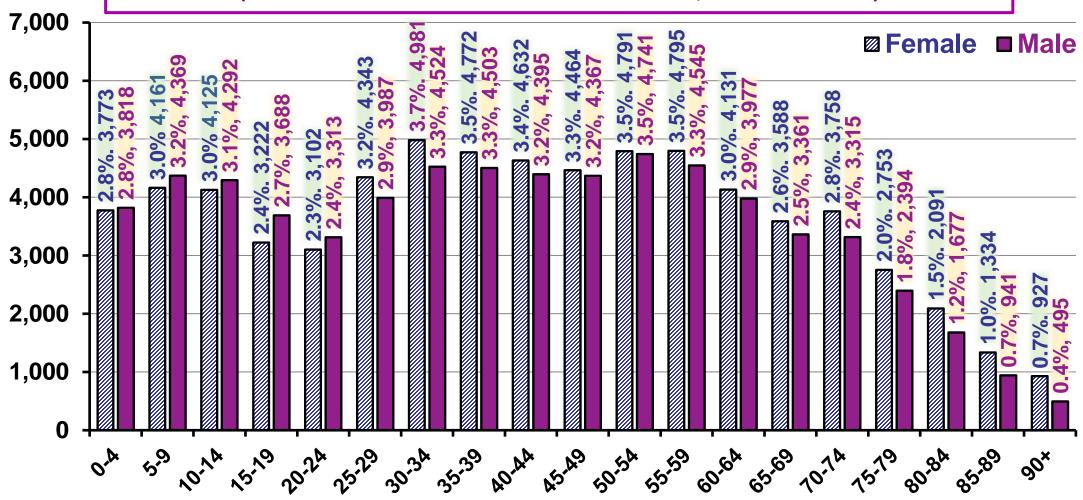
- Population -

2.1.1 Borough: usual resident population by 5-year age groups, total (% & number) – 2021



2.1.2a Borough: usual resident population by 5-year age groups and sex (% & number) – 2021

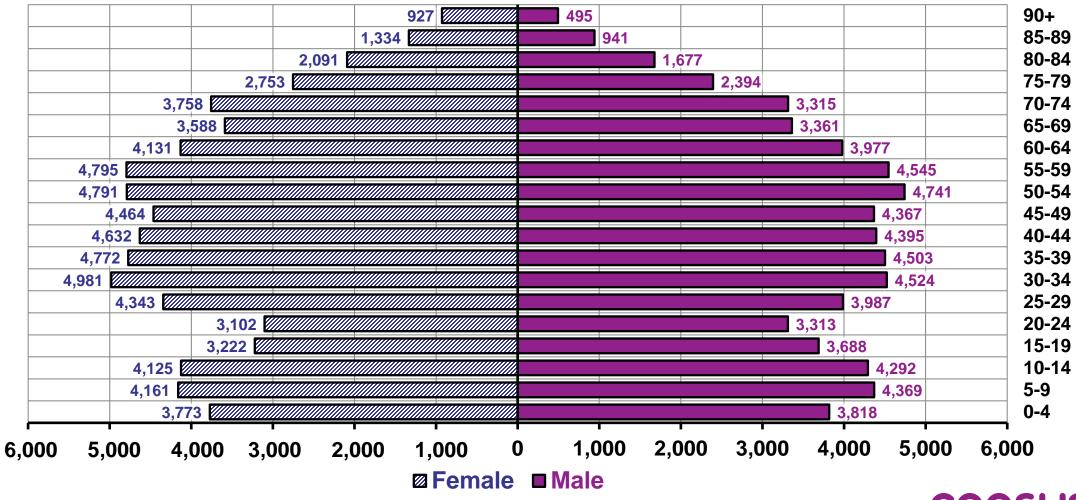
(Source: Office for National Statistics, Census 2021)



CENSUS 2021

2.1.2b Borough: usual resident population by 5-year age groups and sex (number) – 2021

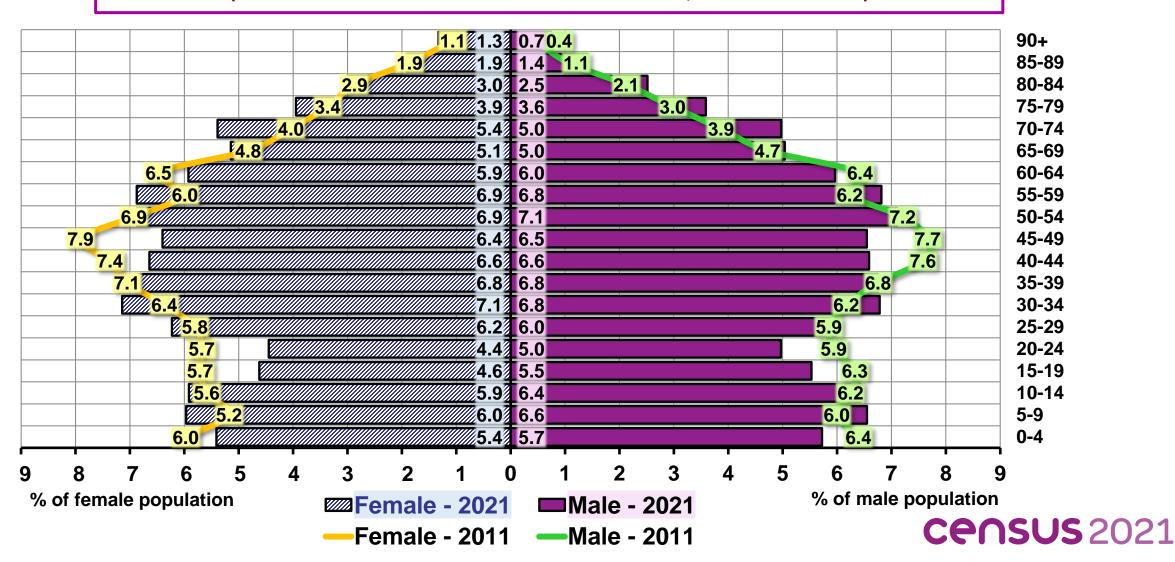
(Source: Office for National Statistics, Census 2021)



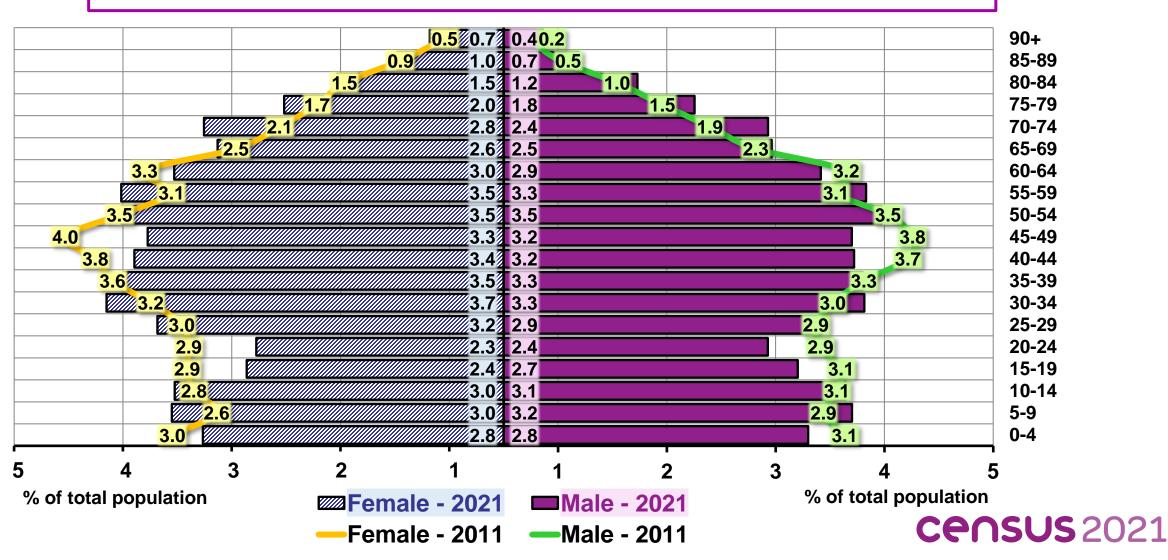
Borough population: Female = 69,743 (51.1%); Male = 66,702 (48.9%); Total = 136,445

CENSUS 2021

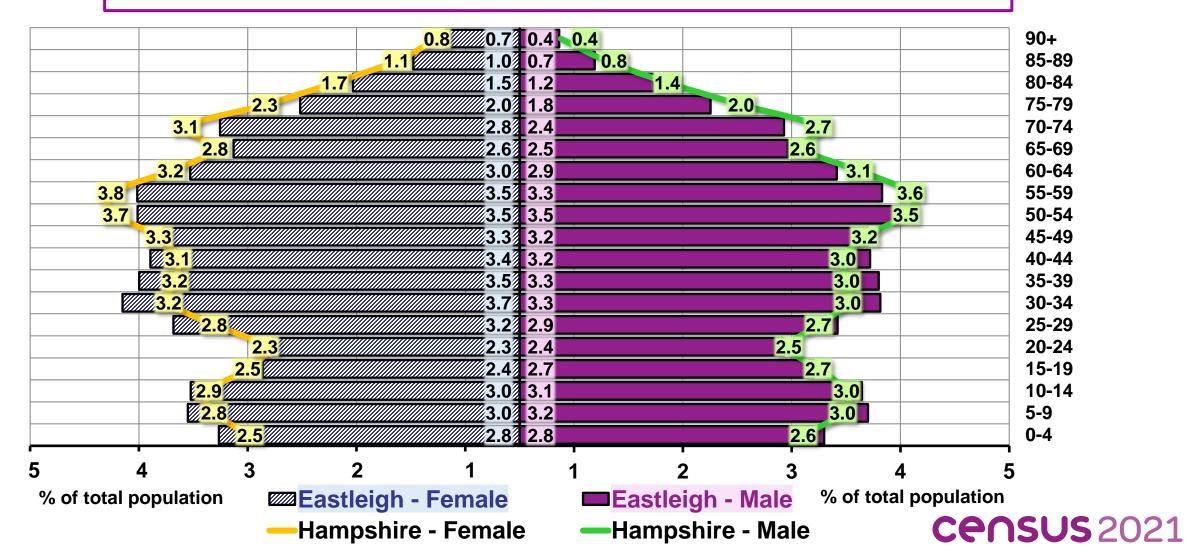
2.1.2c Borough: usual resident population by 5-year age groups & sex (% of male/female) – change 2021 cf. 2011



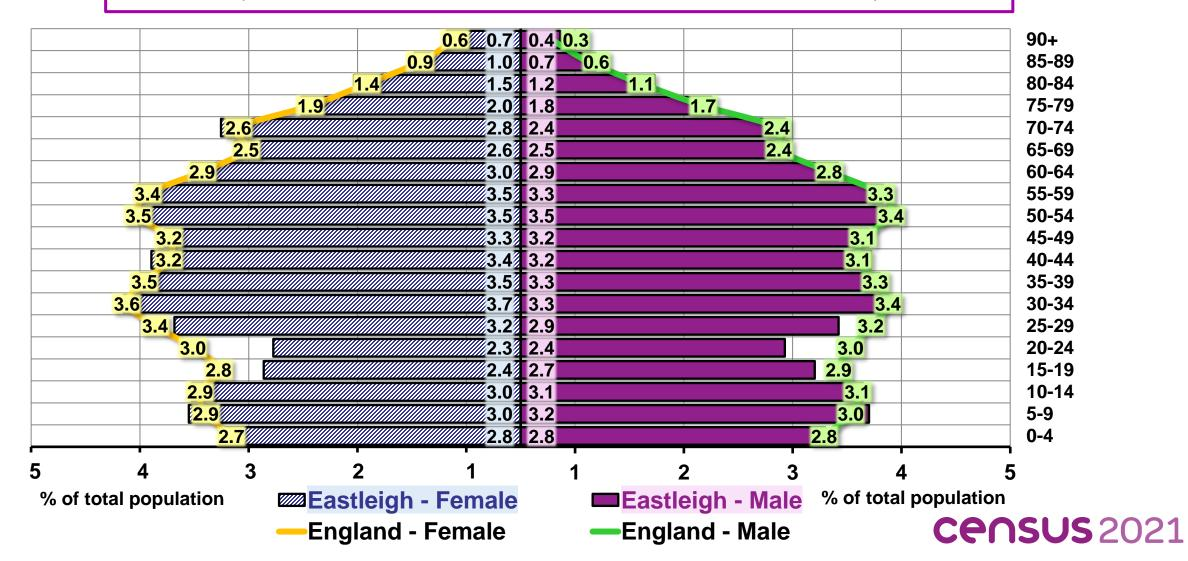
2.1.2d Borough: usual resident population by 5-year age groups & sex (% of total) – change 2021 cf. 2011



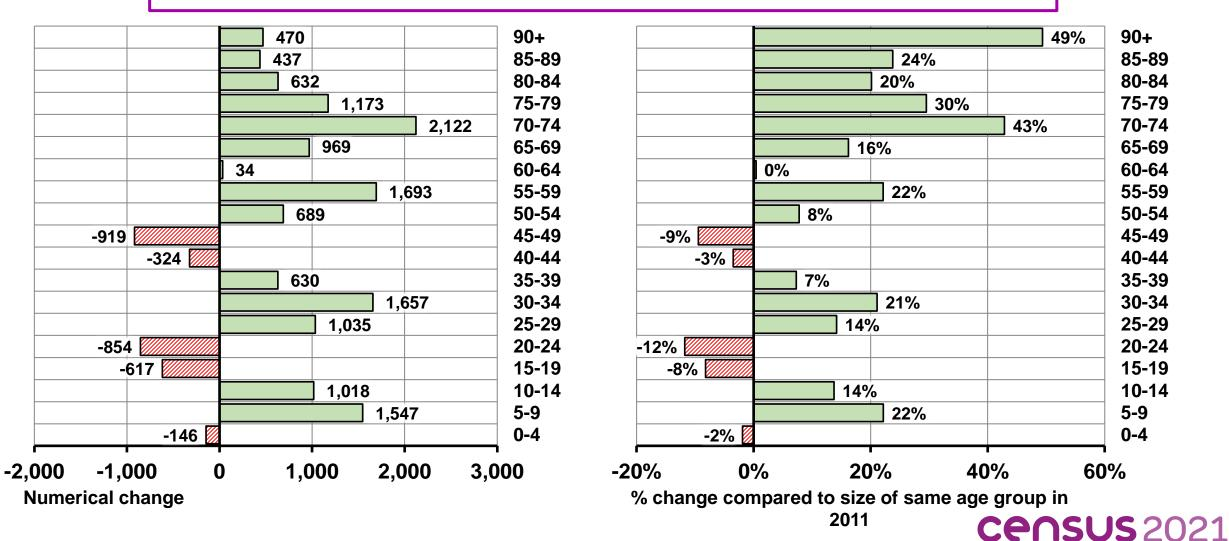
2.1.2e Borough: usual resident population by 5-year age groups & sex (% of total population) – 2021 cf. Hampshire



2.1.2f Borough: usual resident population by 5-year age groups & sex (% of total population) – 2021 cf. England

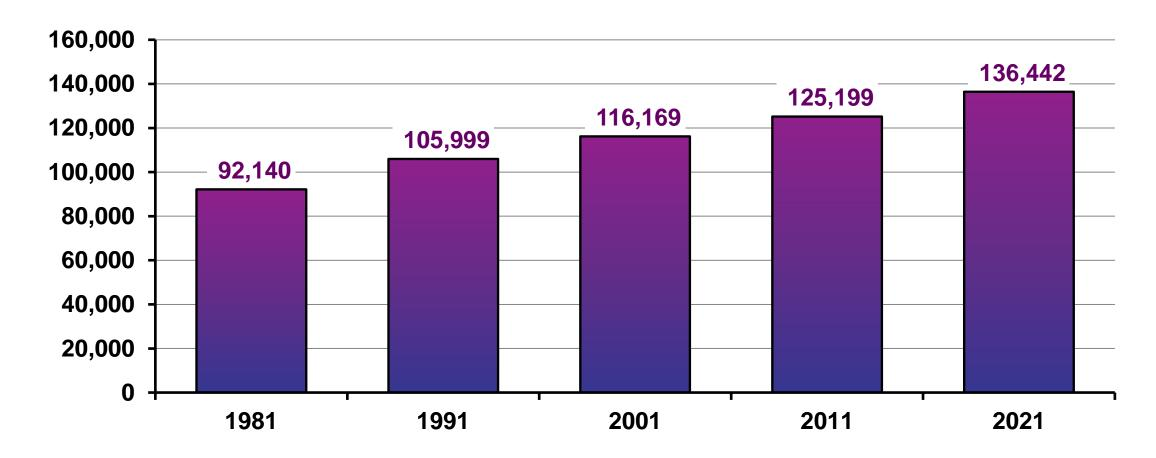


2.1.3 Borough: usual resident population by 5-year age groups (number & %) — change 2021 cf. 2011

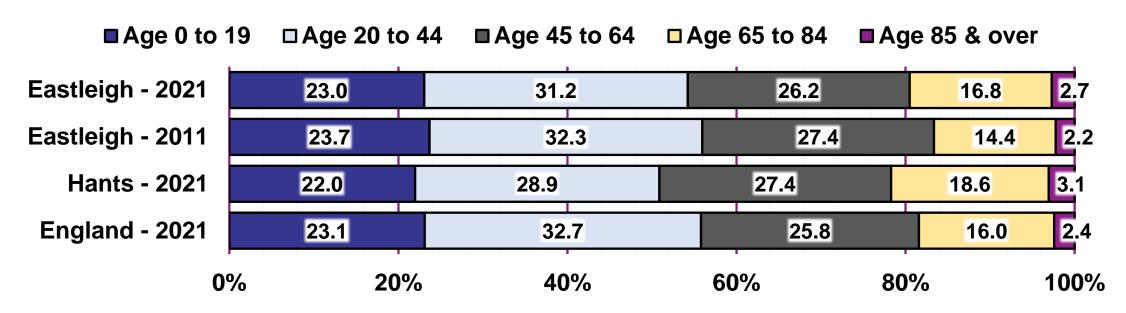


2.1.4 Borough: population growth (number) - 1981 to 2021

(Source: Office for National Statistics, Census 1981, 1991, 2001 & 2021)



2.1.5 Borough: usual resident population by broad age groups (%) – cf. 2011, Hampshire, & England



	Total dependency ratio ¹	Child dependency ratio ²	Older age dependency ratio ³
Eastleigh – 2021	74.1%	40.1%	34.0%
Eastleigh – 2011	67.6%	39.7%	27.9%
Hants - 2021	77.5%	39.0%	38.5%
England - 2021	71.0%	39.5%	31.5%

¹Ratio of children (0-19) and people of older age (65 & over) to the working age population (20-64).

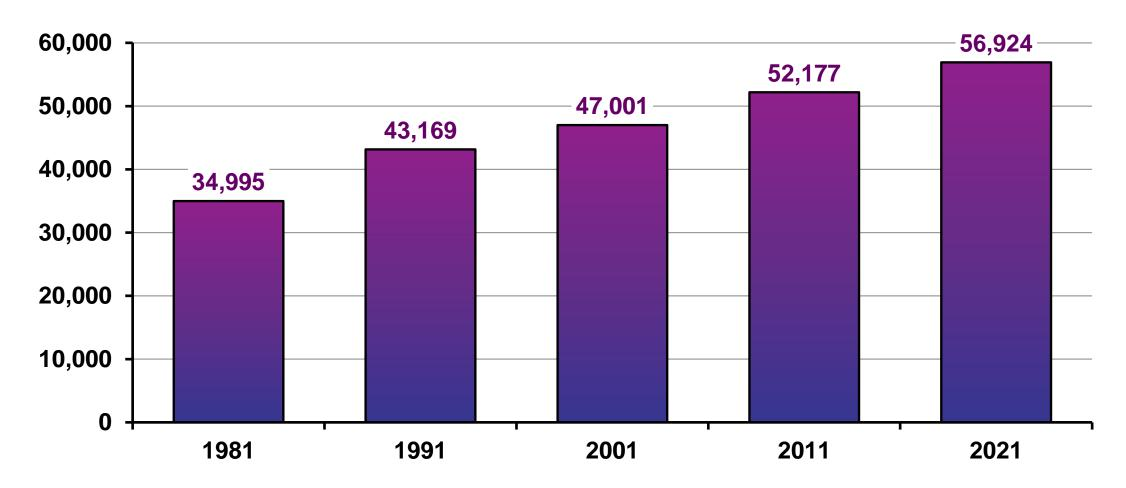


Ratio of children (0-19) to the working age population (20-64).

³Ratio of people of older age (65 & over) to the working age population (20-64).

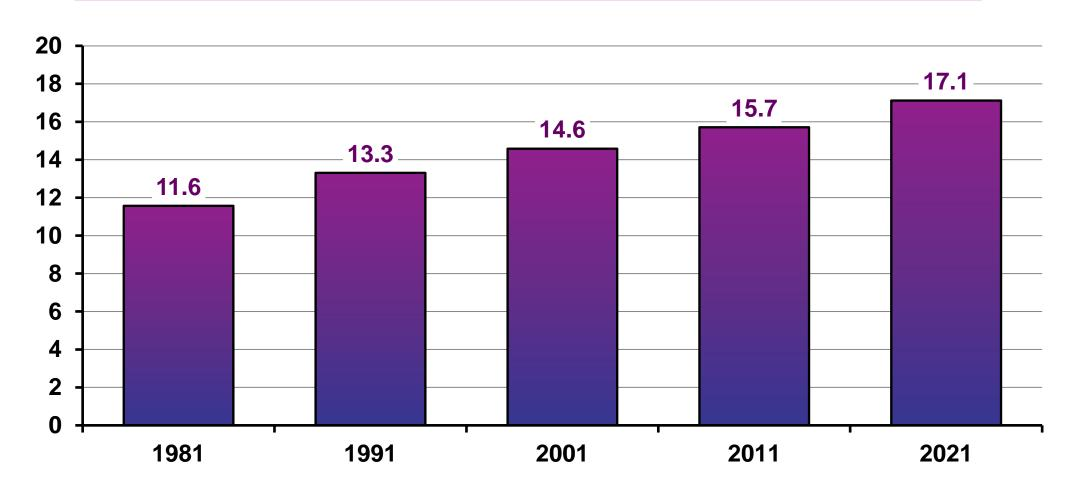
2.2 Borough: dwellings / household spaces (number) - 1981 to 2021

(Source: Office for National Statistics, 1981, 1991, 2001 & 2021)



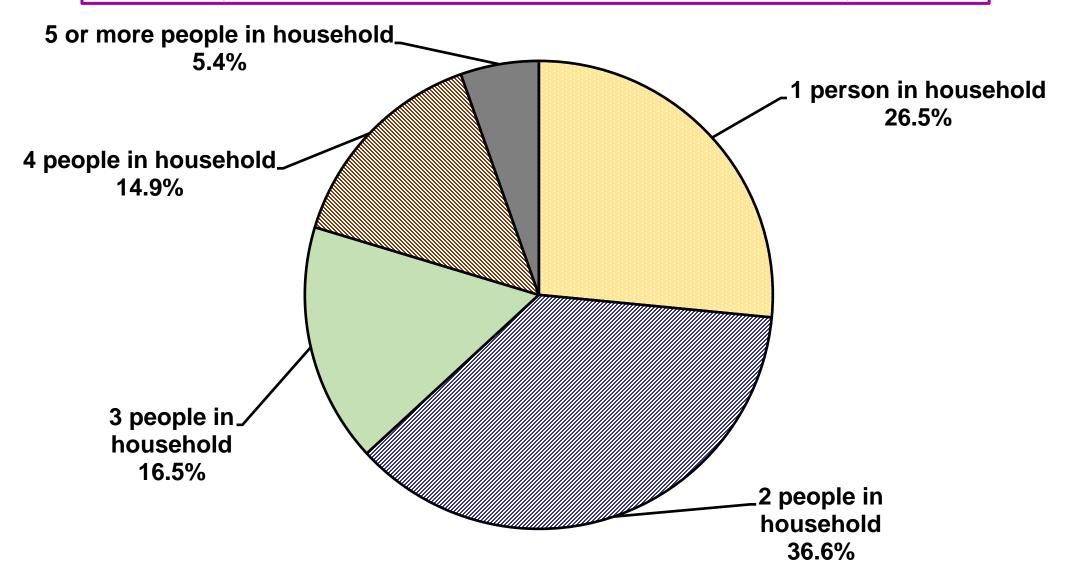
2.3 Borough: usual resident population density (persons per hectare) – 1981-2021

(Source: Office for National Statistics, 1981, 1991, 2001 & 2021)

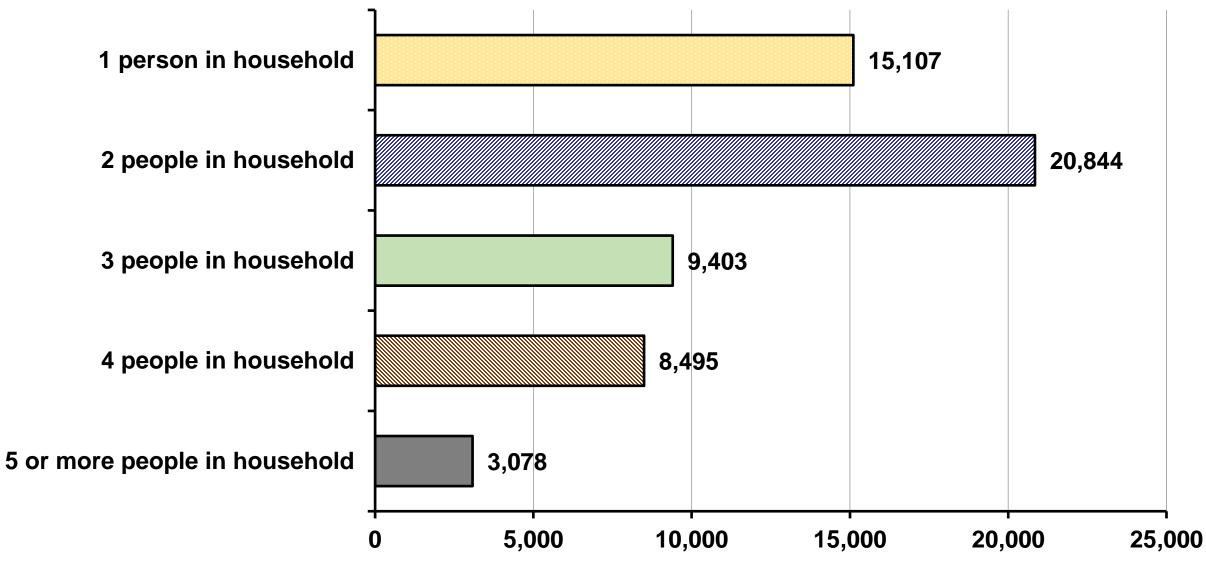




2.4a Borough: household size (%)

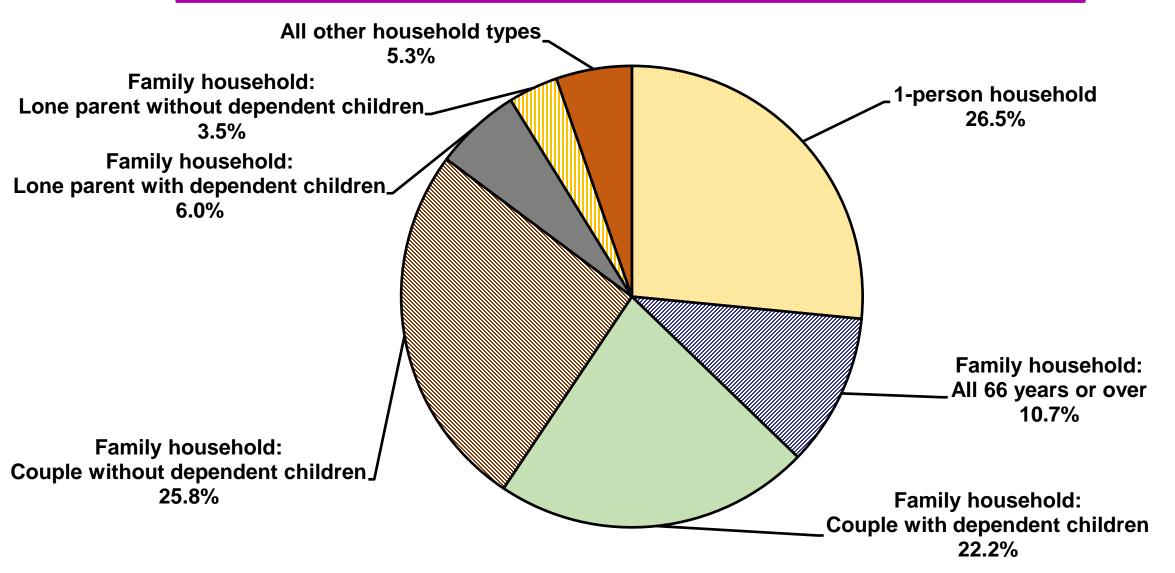


2.4b Borough: household size (number)

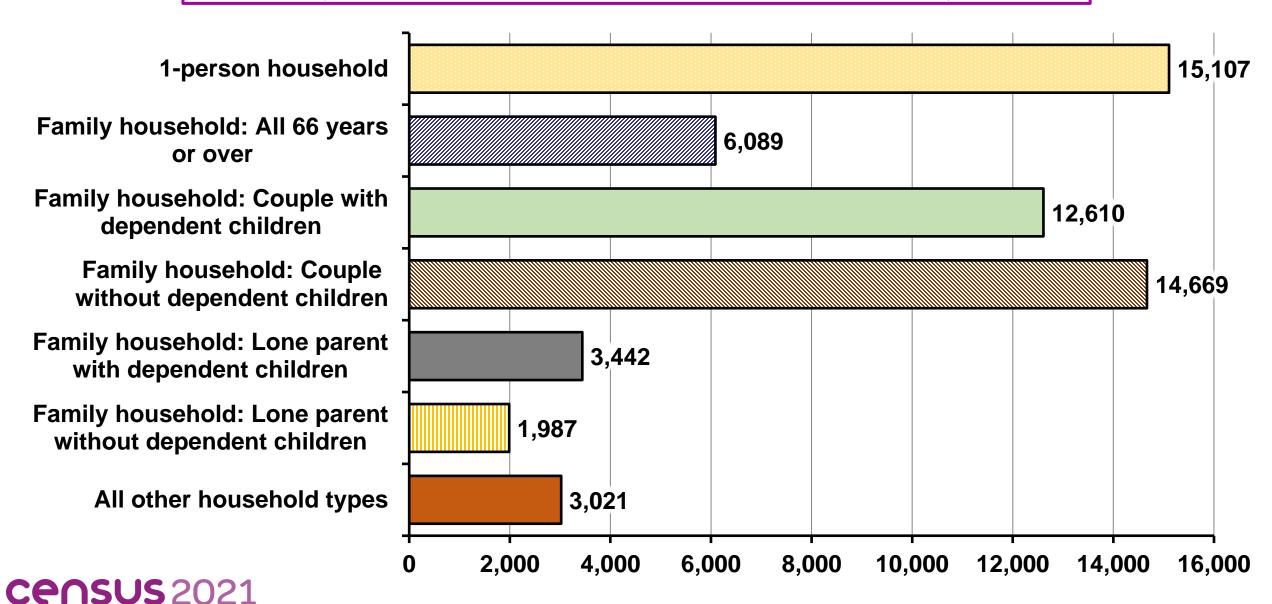




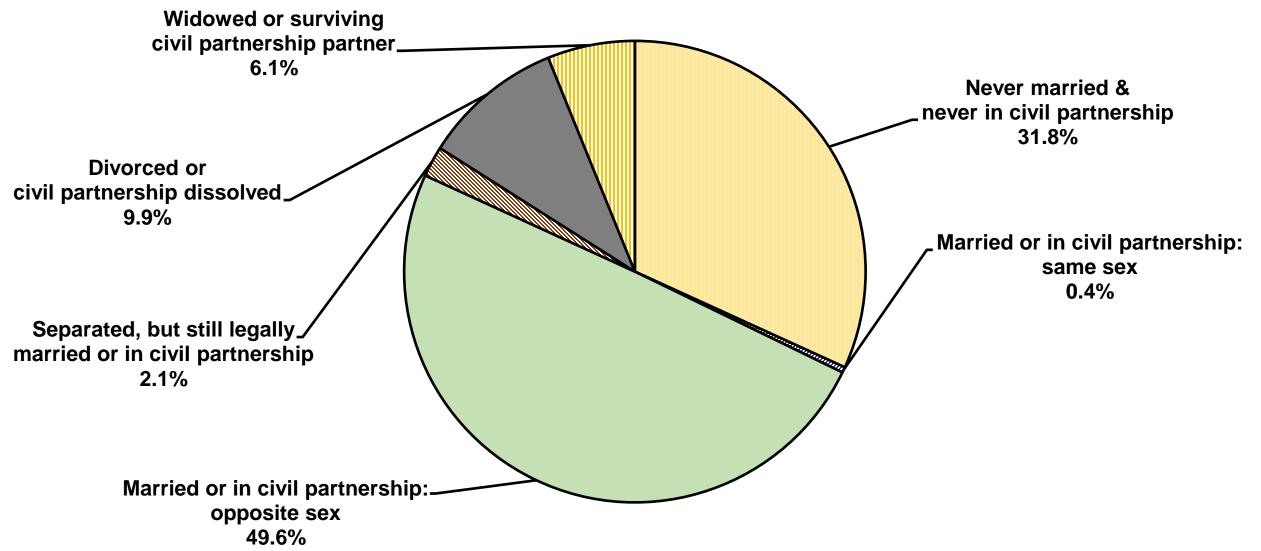
2.5a Borough: households by composition (%)



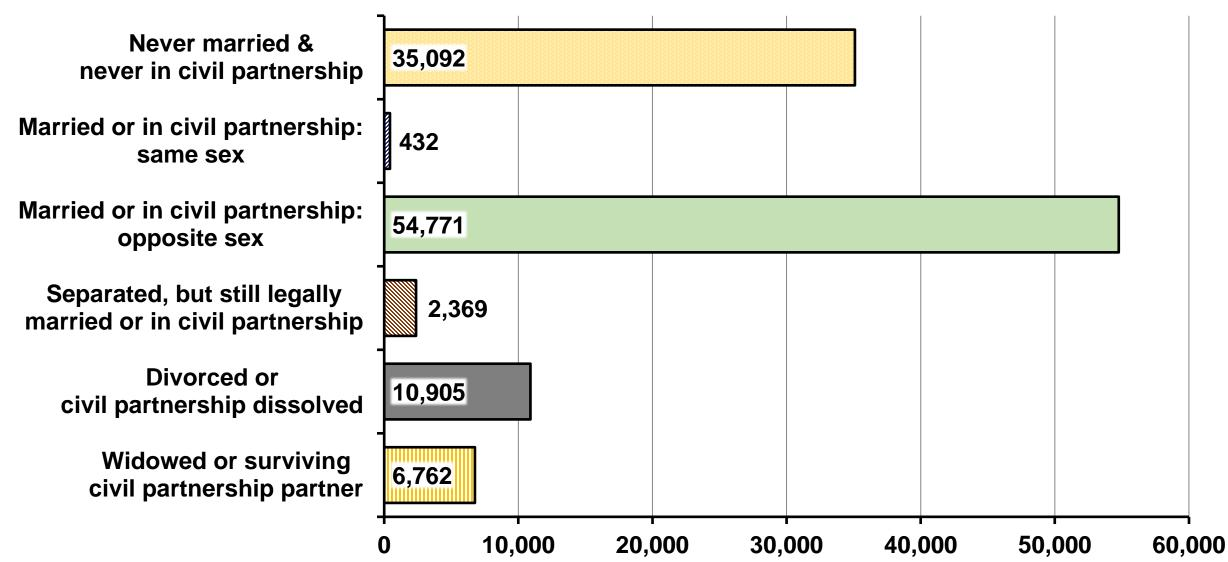
2.5b Borough: households by composition (number)



2.6a Borough: usual residents (aged 16+) by legal partnership status (%) (Source: Office for National Statistics, March 2021)



2.6b Borough: usual residents (aged 16+) by legal partnership status (number) (Source: Office for National Statistics, March 2021)





- Deprivation -

2.7a Borough: households by deprivation dimensions (%)

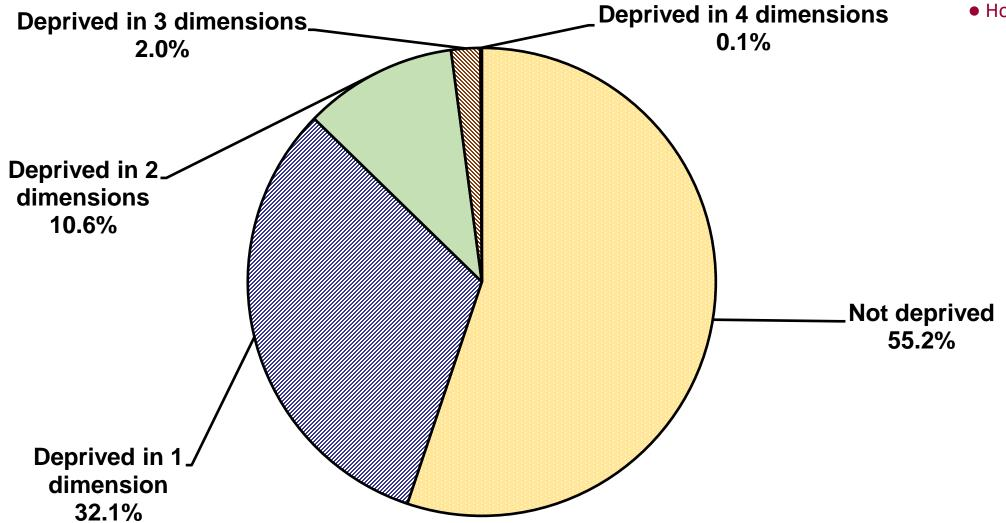
(Source: Office for National Statistics, March 2021)

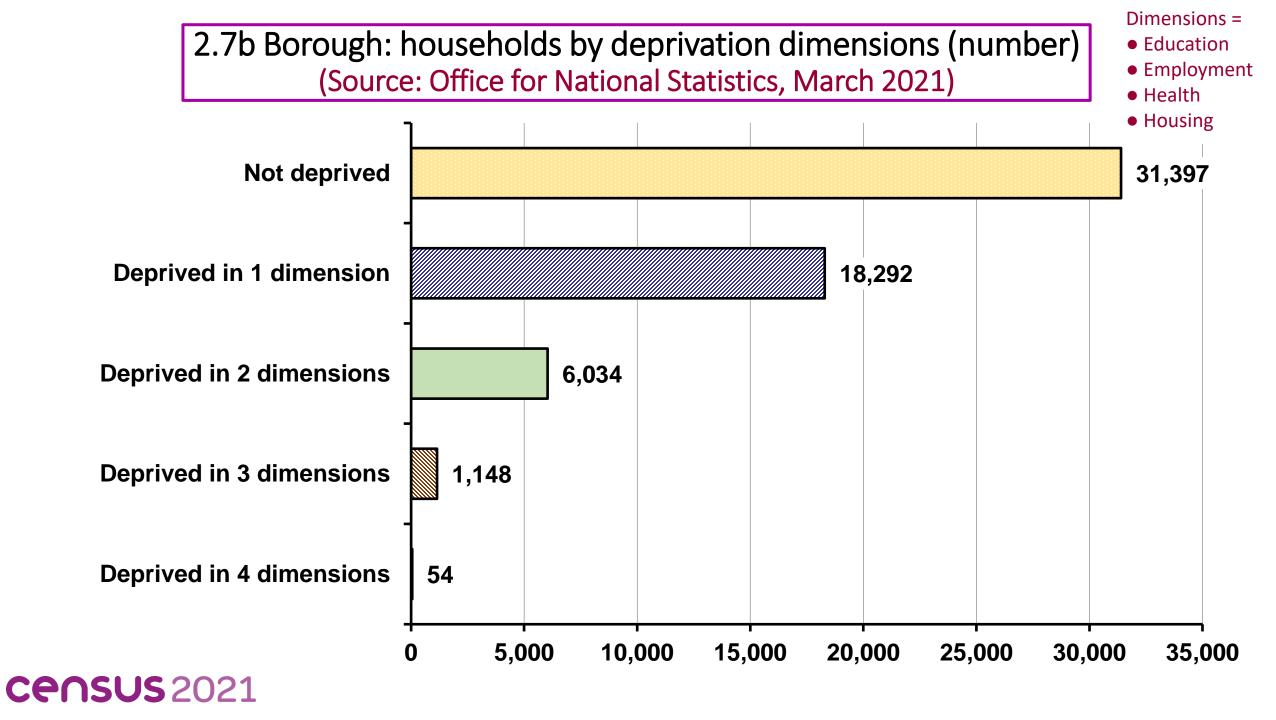


- Education
- Employment

Dimensions =

- Health
- Housing





2.7c Borough: households by deprivation dimensions (%)

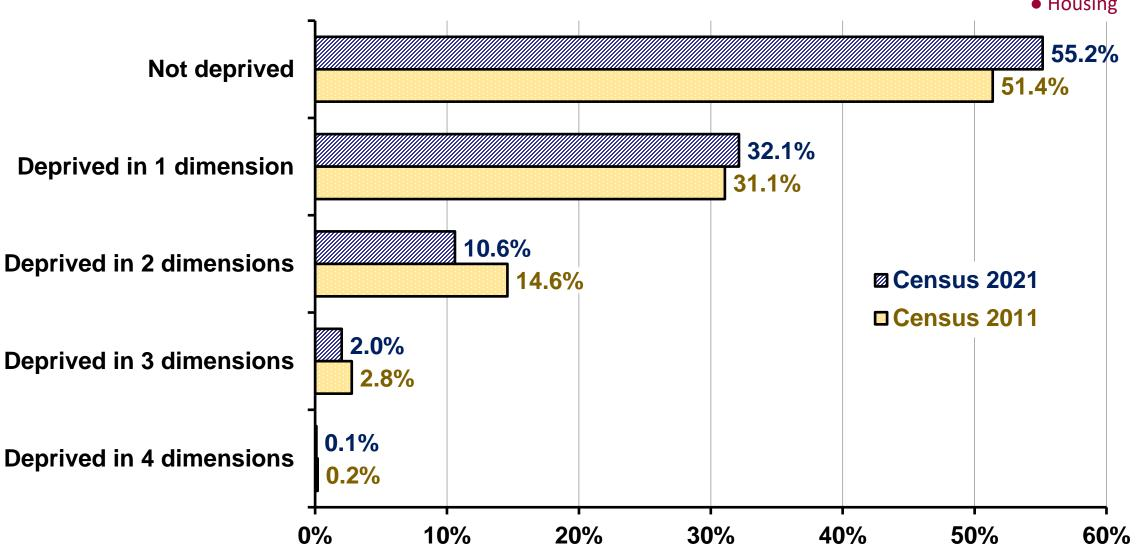
(Source: Office for National Statistics, March 2011 & 2021)



Employment

Dimensions =

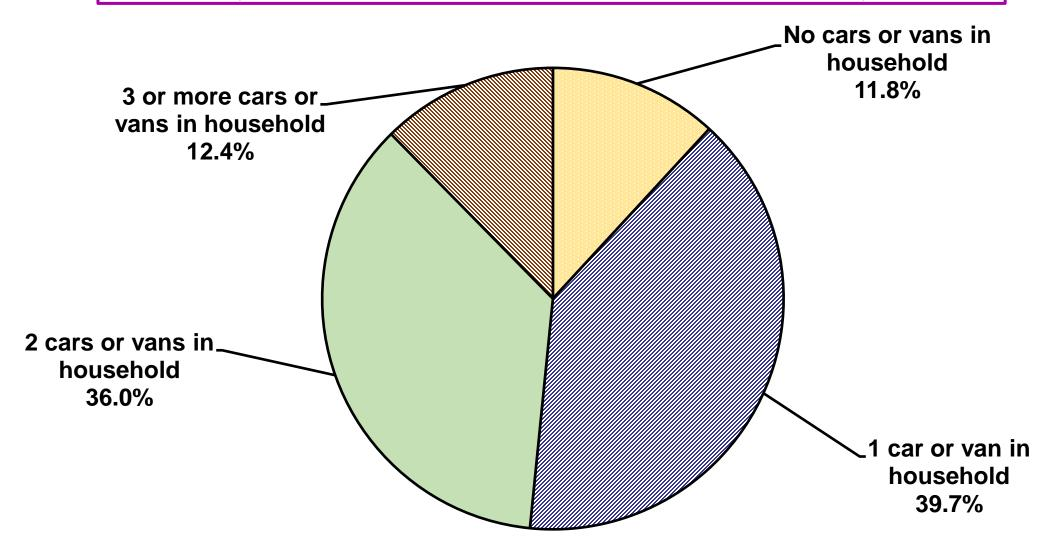
- Health
- Housing



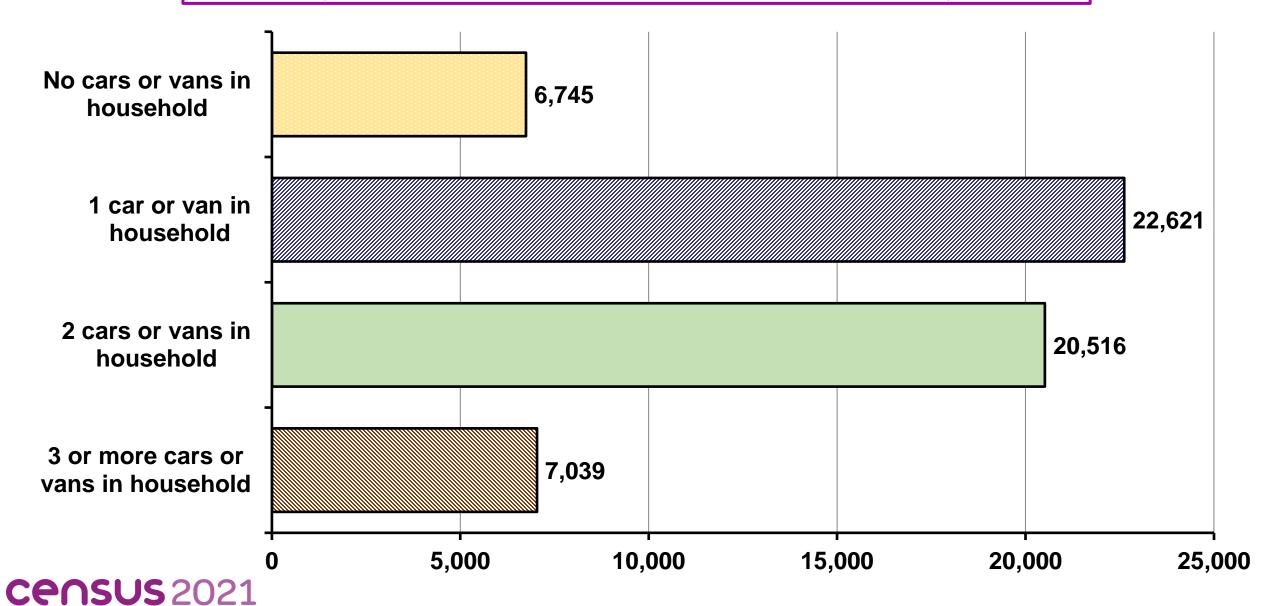


- Environment -

2.8a Borough: car or van availability per household (%)

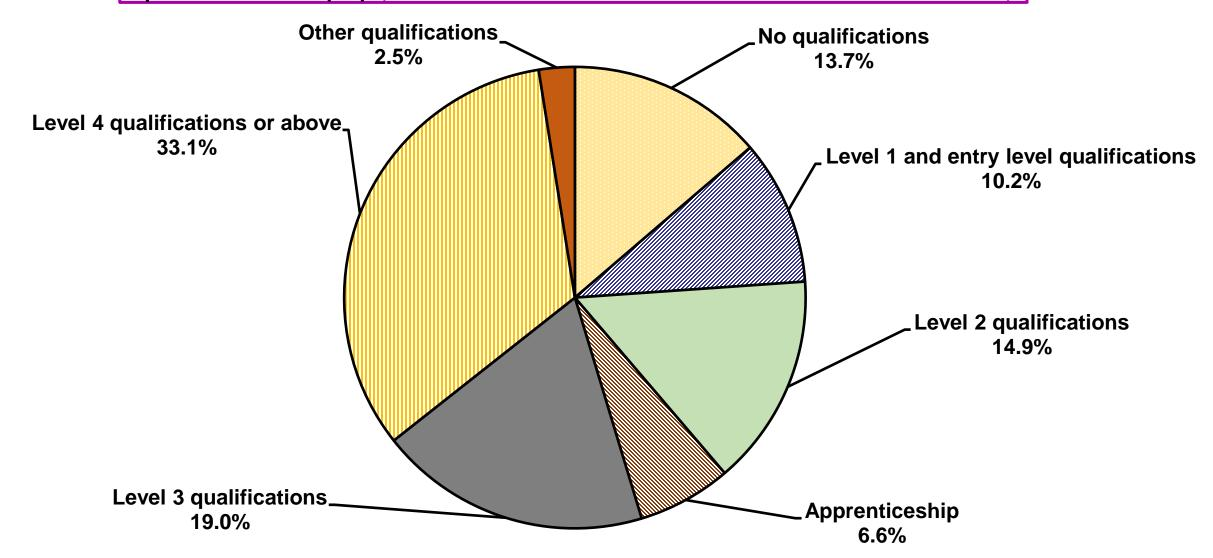


2.8b Borough: car or van availability per household (number)

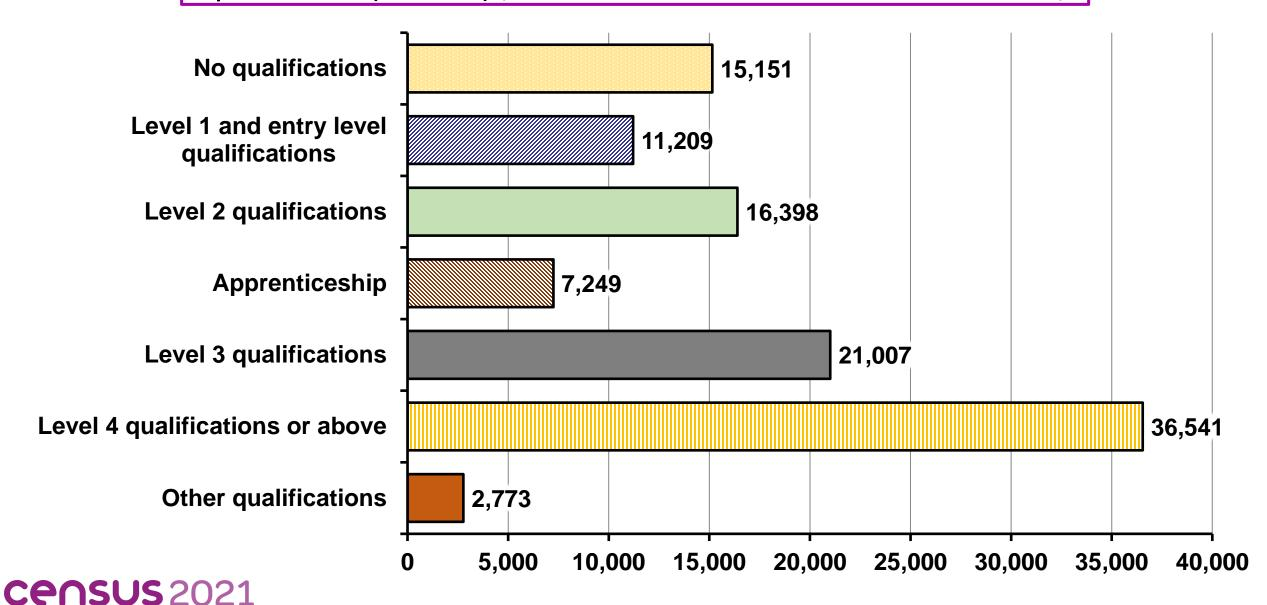


- Economy -

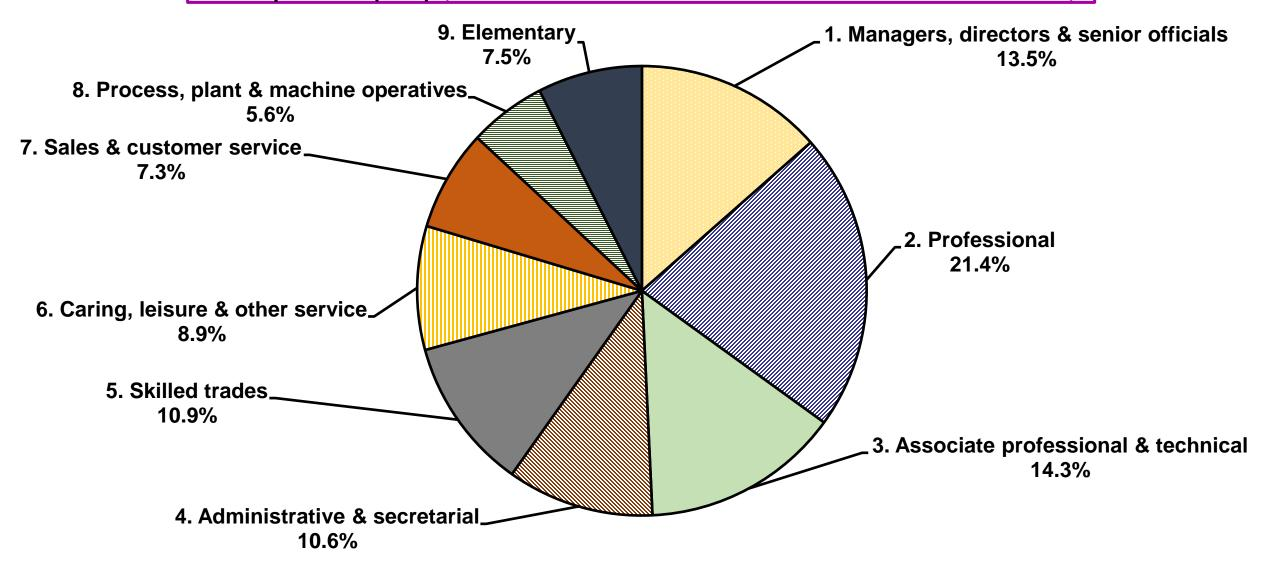
2.9a Borough: usual residents (aged 16+) by highest level of qualification (%) (Source: Office for National Statistics, March 2021)



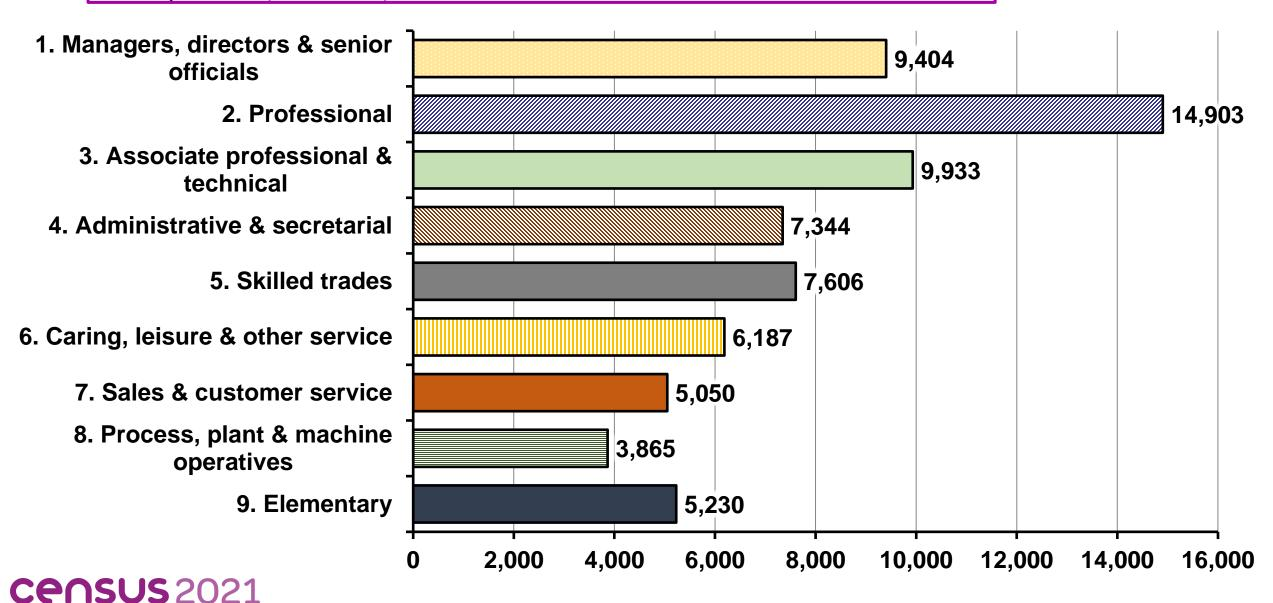
2.9b Borough: usual residents (aged 16+) by highest level of qualification (number) (Source: Office for National Statistics, March 2021)



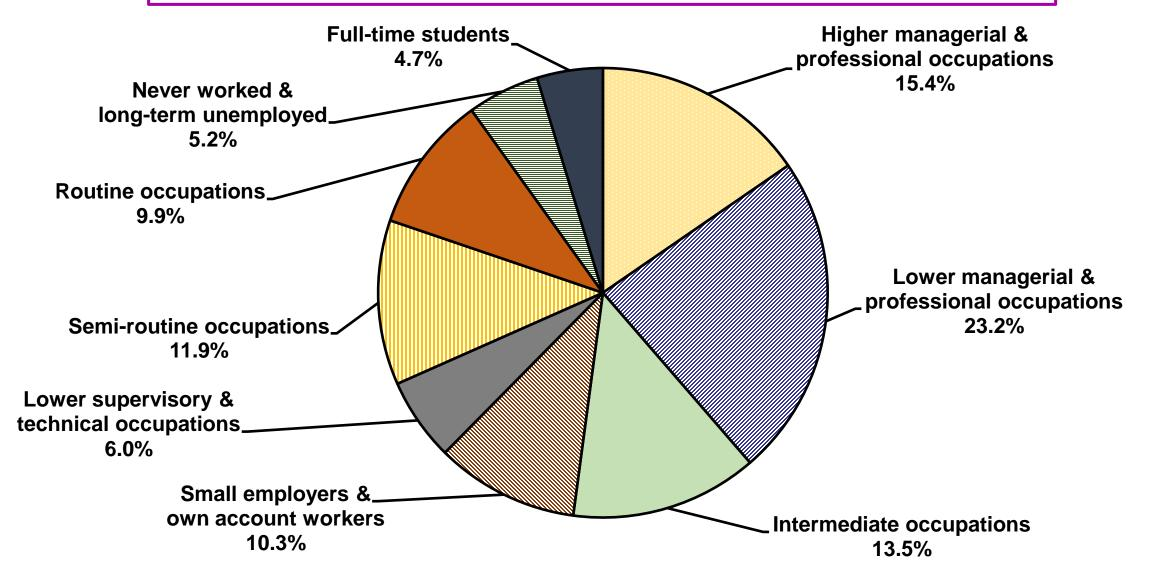
2.10a Borough: employed usual residents (aged 16+) by occupation (%*) (Source: Office for National Statistics, March 2021)



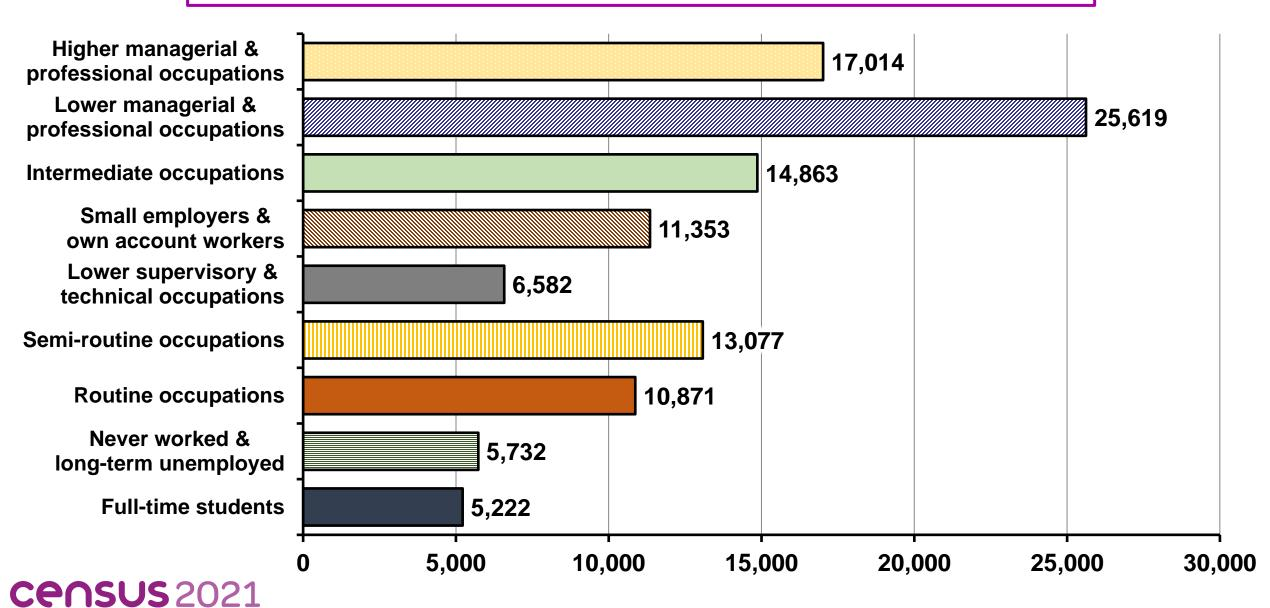
2.10b Borough: employed usual residents (aged 16+) by occupation (number) (Source: Office for National Statistics, March 2021)



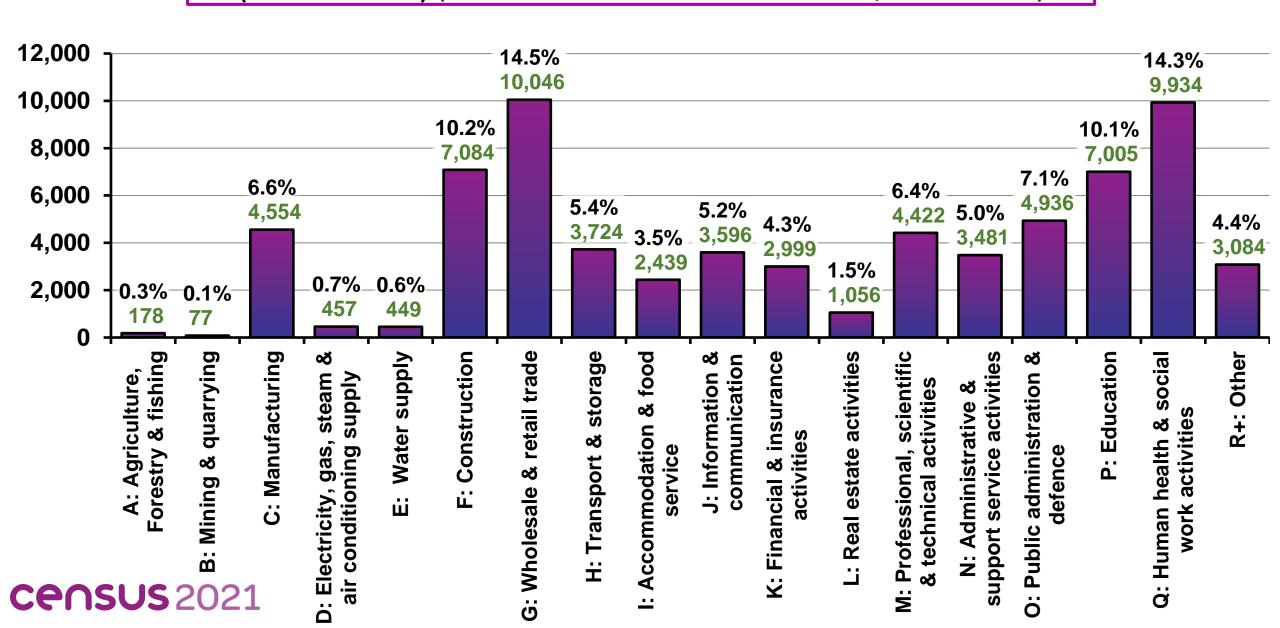
2.11a Borough: usual residents (aged 16+) by occupation-based socio-economic position (%*) (Source: Office for National Statistics, March 2021)



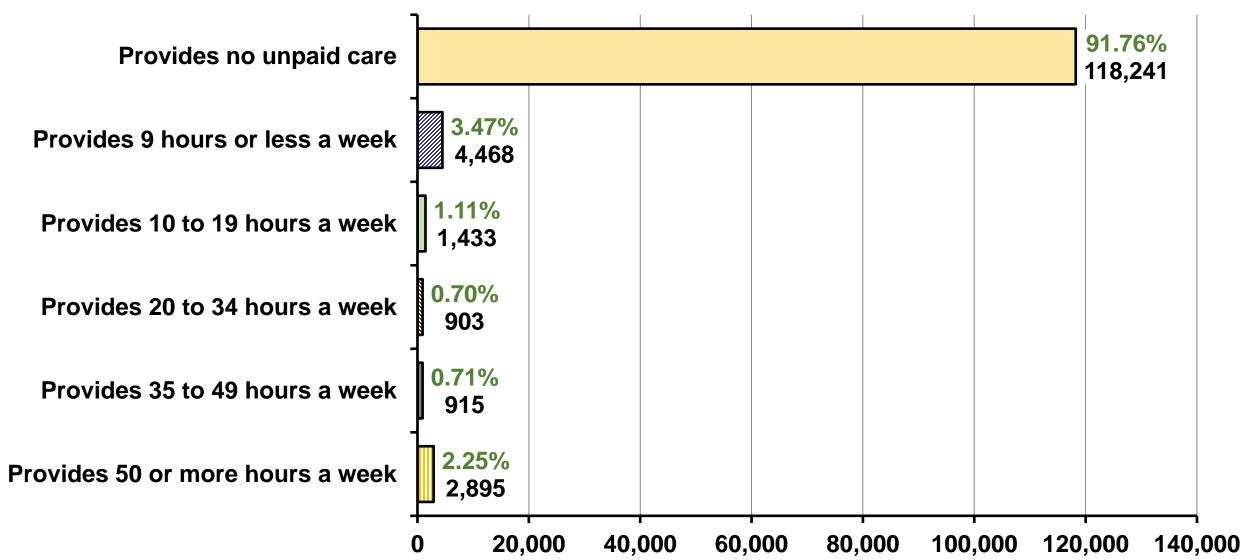
2.11b Borough: usual residents (aged 16+) by occupation-based socioeconomic position (number) (Source: Office for National Statistics, March 2021)



2.11c Borough: employed usual residents (aged 16 +) by industry (% & number) (Source: Office for National Statistics, March 2021)



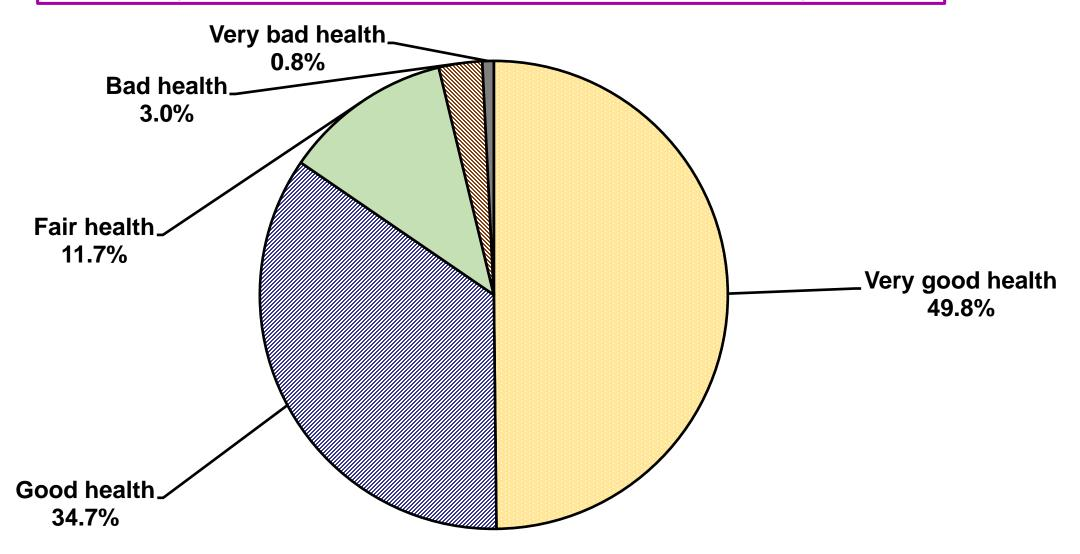
2.11d Borough: usual residents (aged 5+) providing unpaid care (number & %) (Source: Office for National Statistics, March 2021)



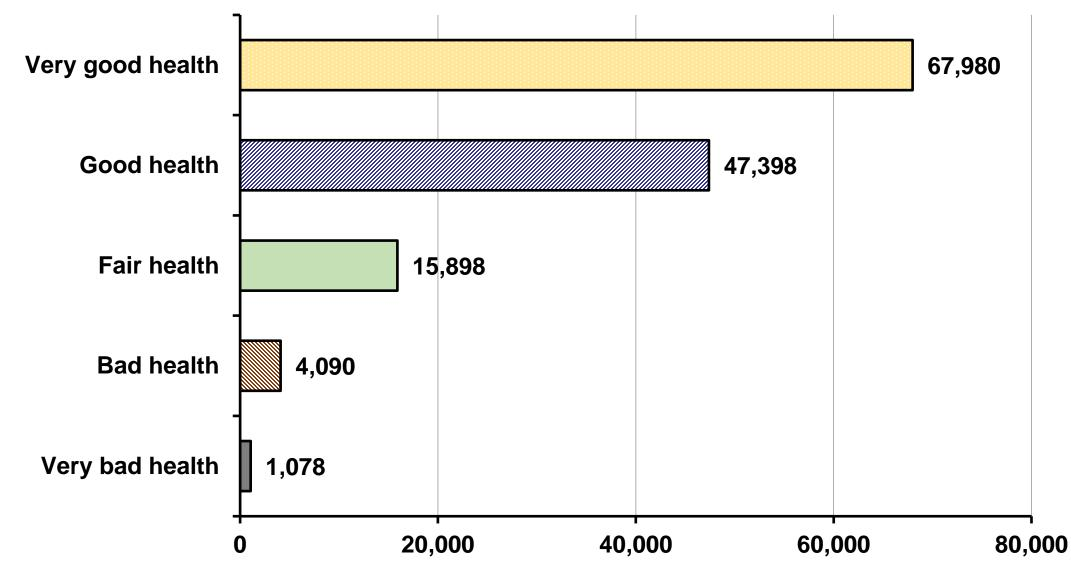


- Health -

2.12a Borough: general health of usual residents (%)

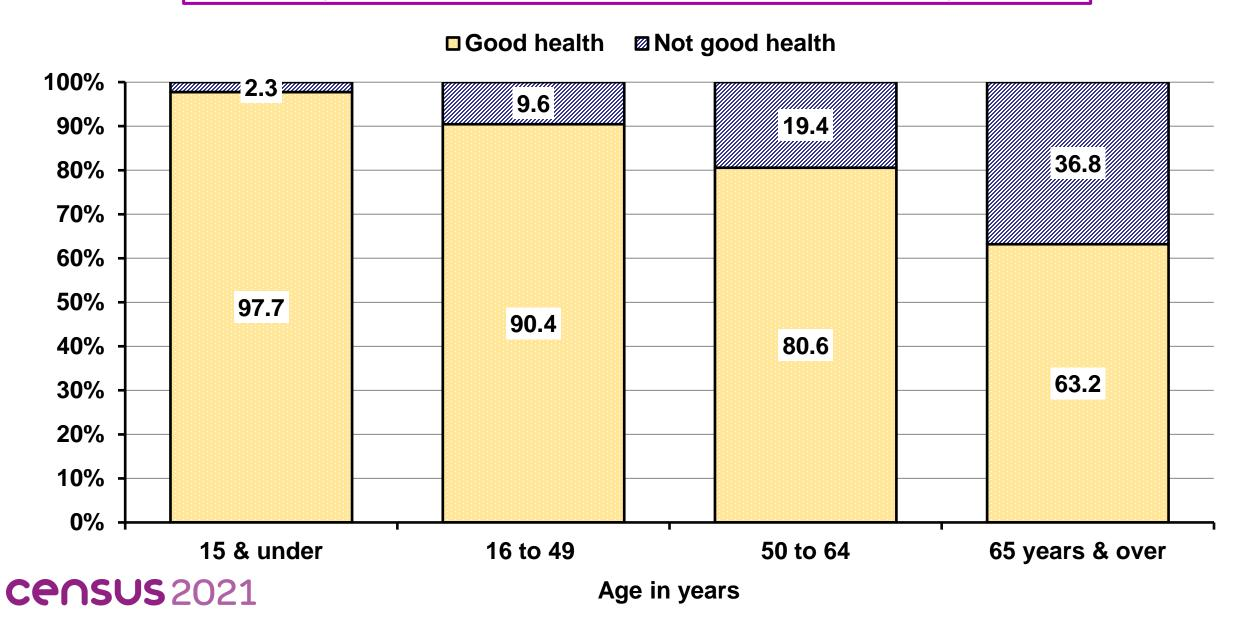


2.12b Borough: general health of usual residents (number)

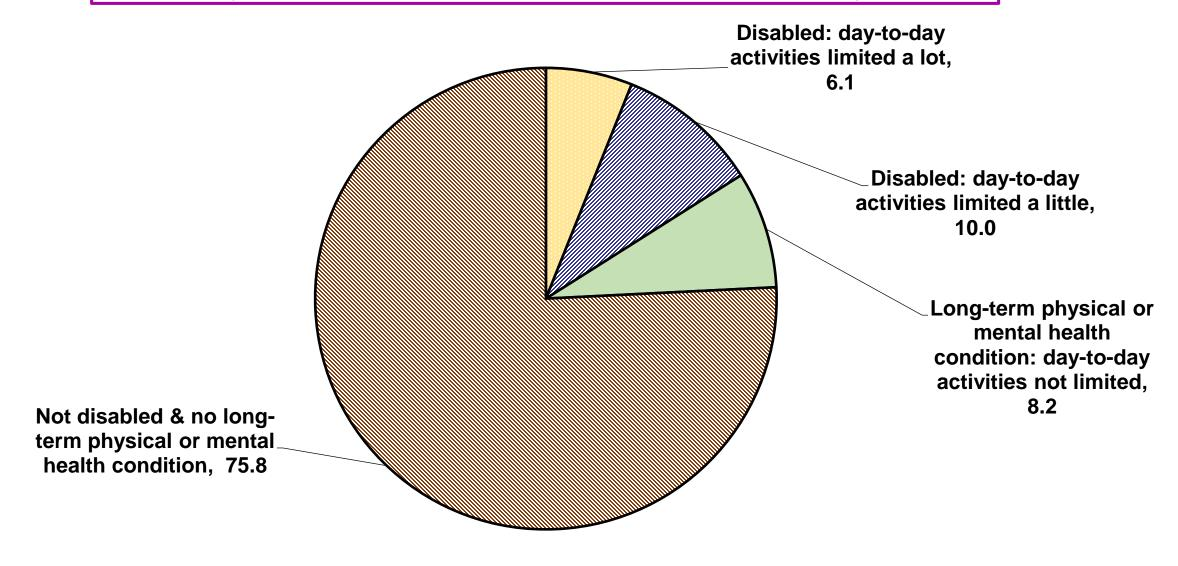




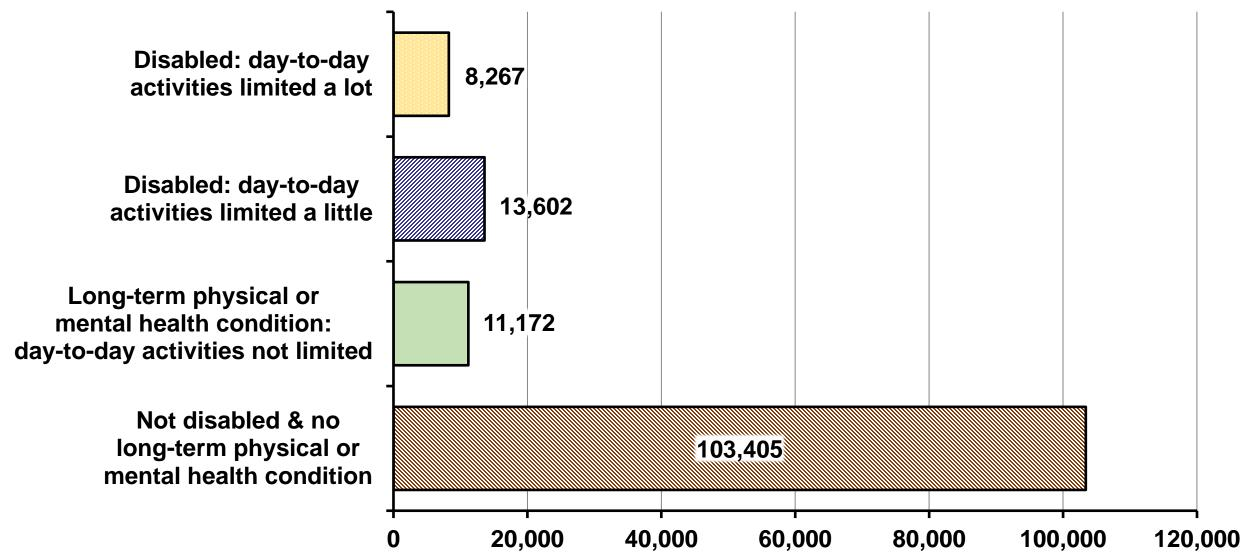
2.12c Borough: general health of usual residents (%)



2.13a Borough: disability status of usual residents (%)

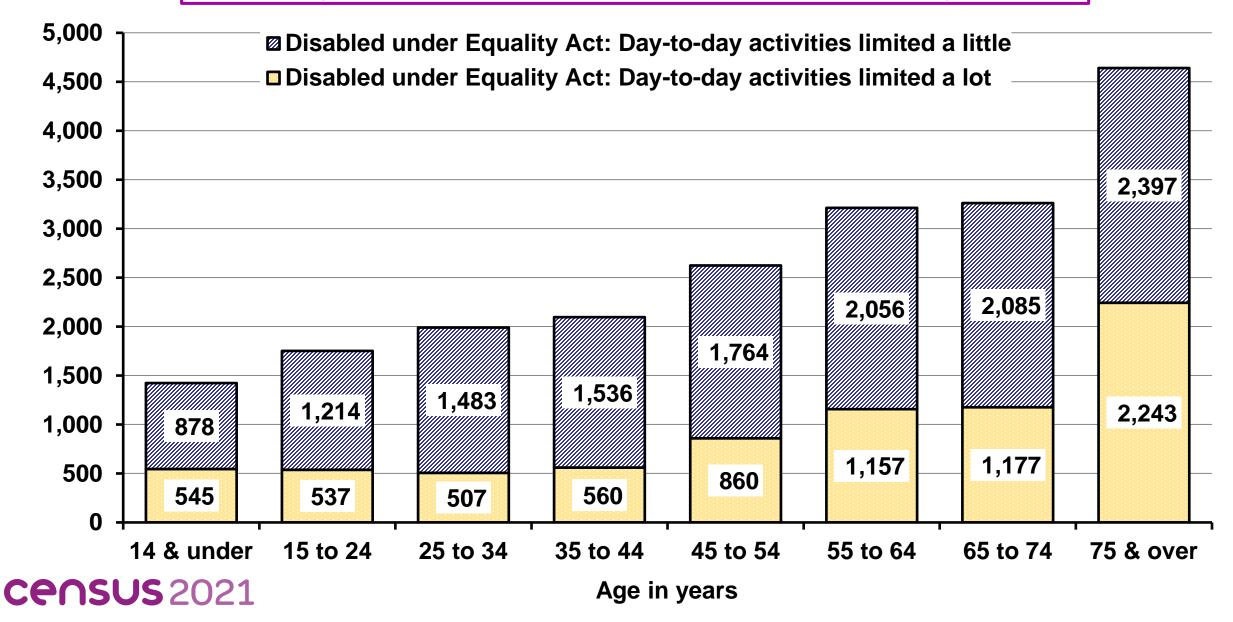


2.13b Borough: disability status of usual residents (number)



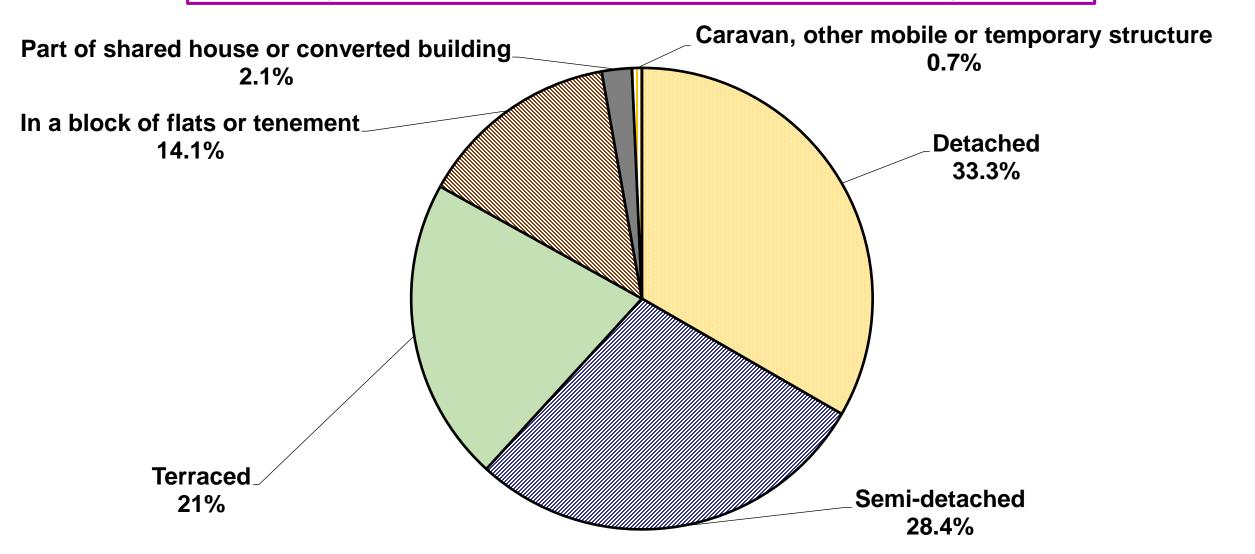


2.13c Borough: disability status of usual residents (number)

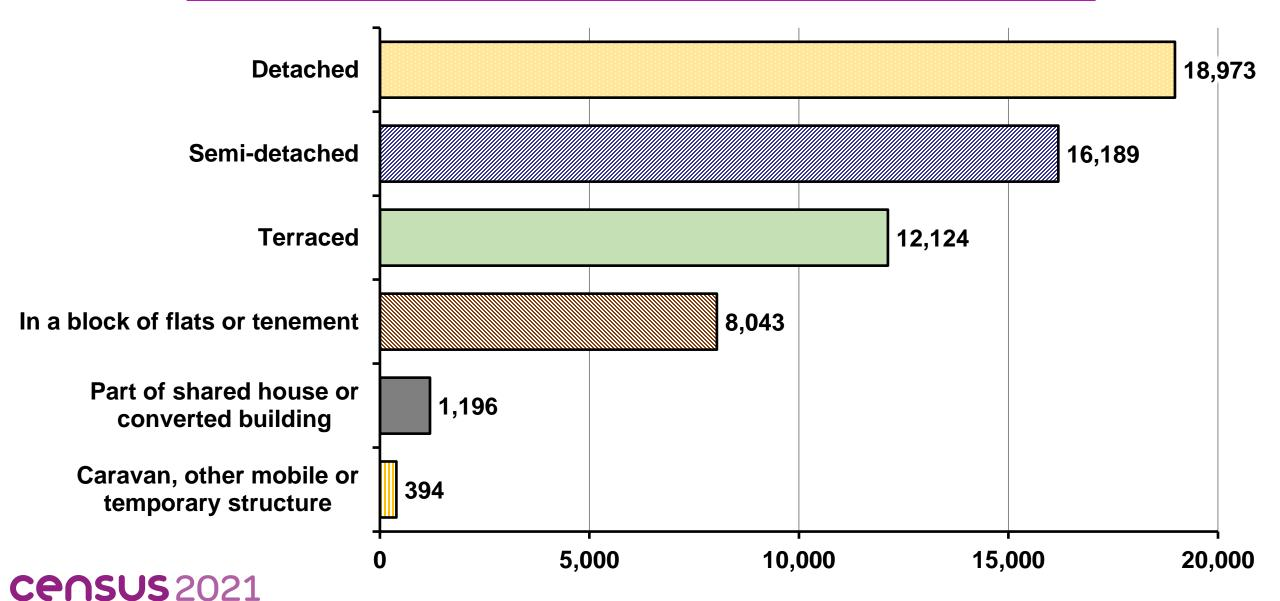


- Housing -

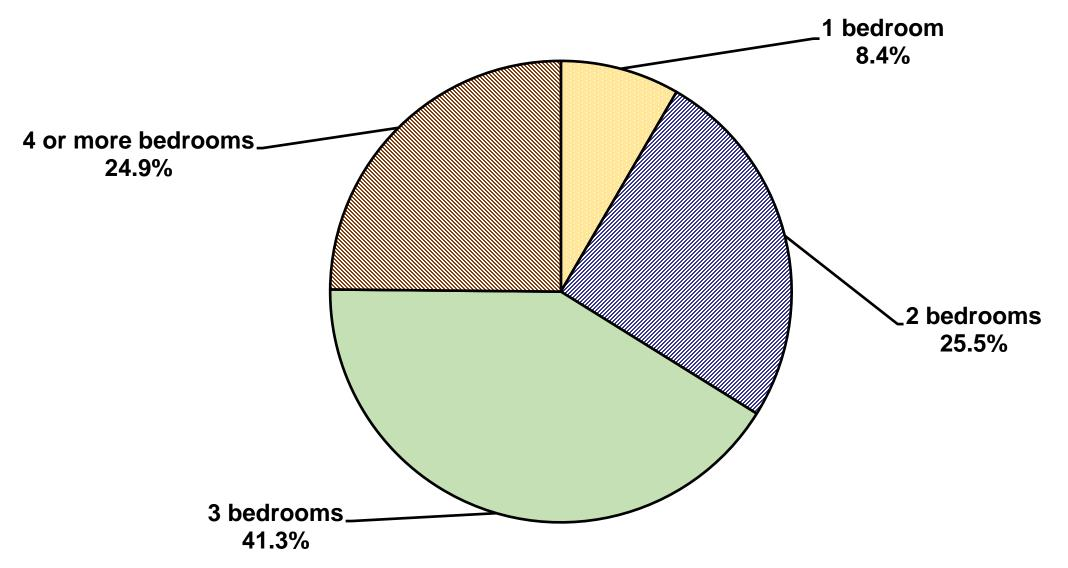
2.14a Borough: type of accommodation by household (%)



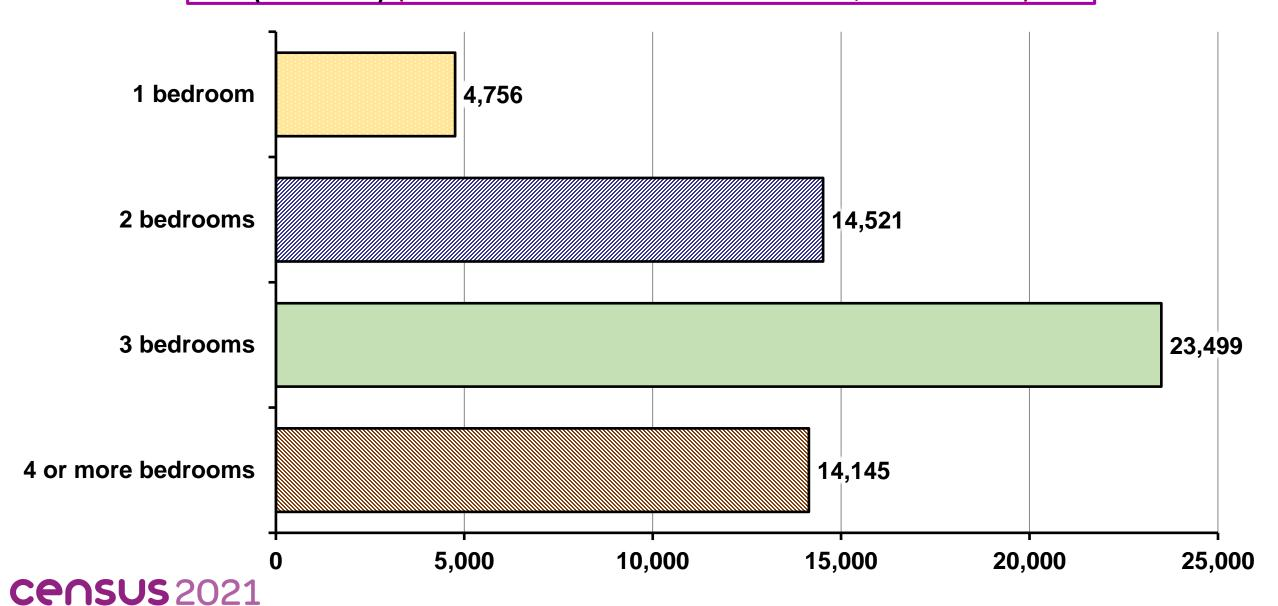
2.14b Borough: type of accommodation by household (number) (Source: Office for National Statistics, March 2021)



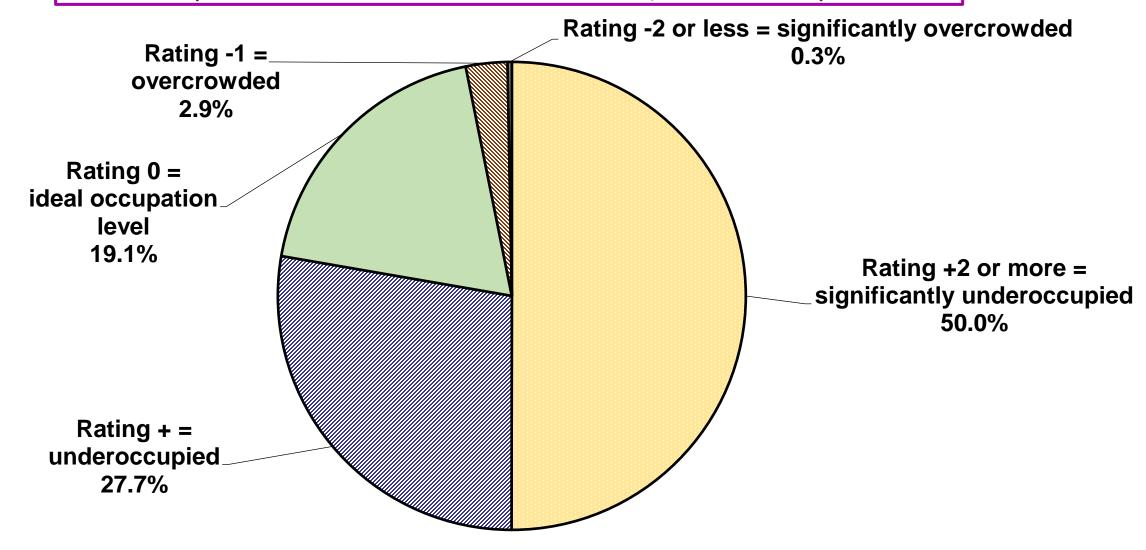
2.15a Borough: number of bedrooms per household (%)



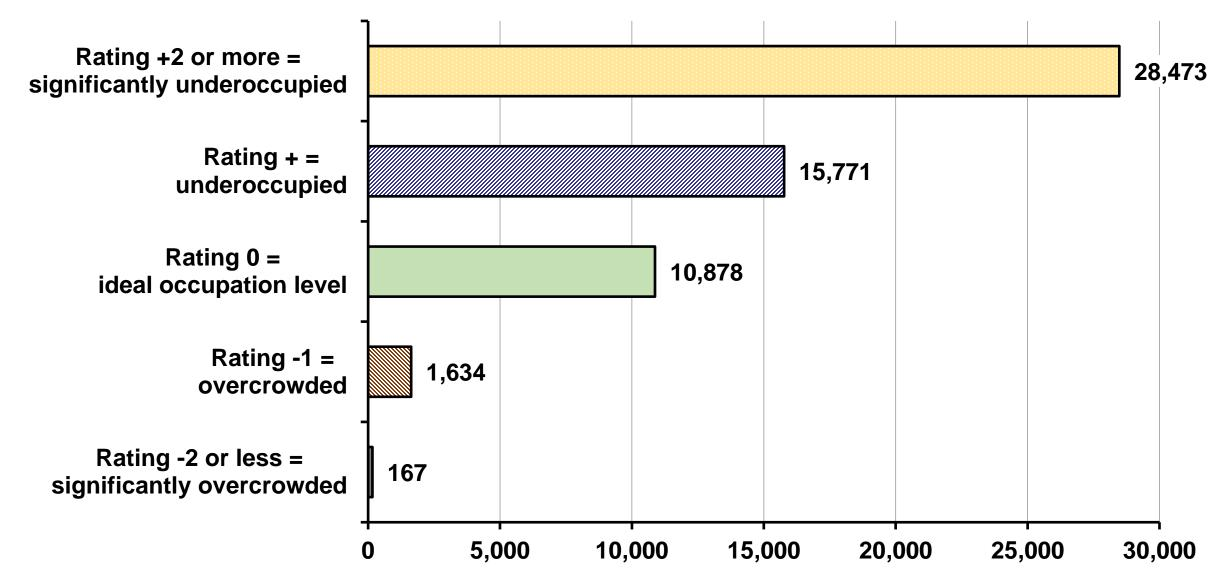
2.15b Borough: number of bedrooms per household (number) (Source: Office for National Statistics, March 2021)



2.16a Borough: households by room occupancy rating (%)

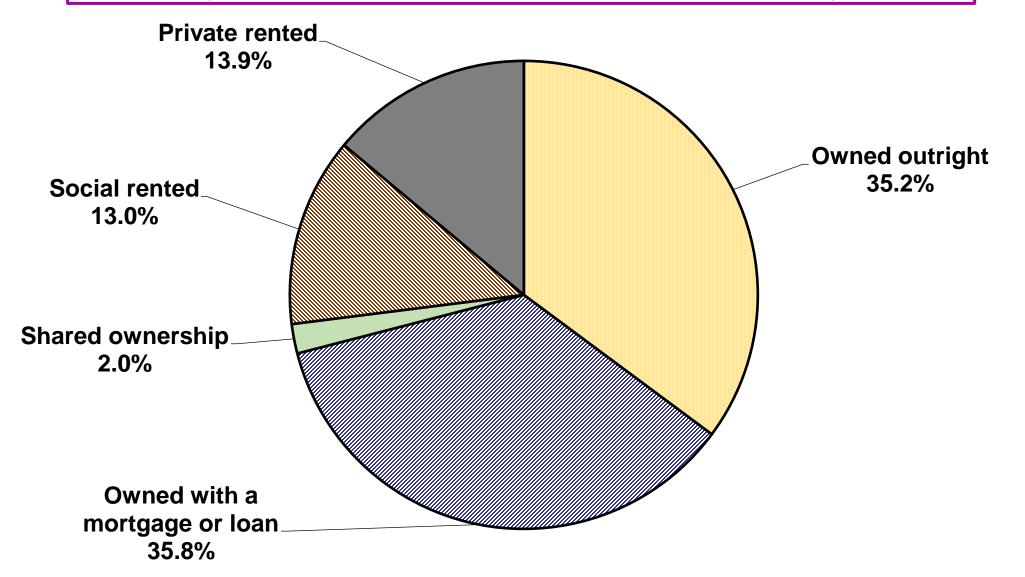


2.16b Borough: households by room occupancy rating (number) (Source: Office for National Statistics, March 2021)

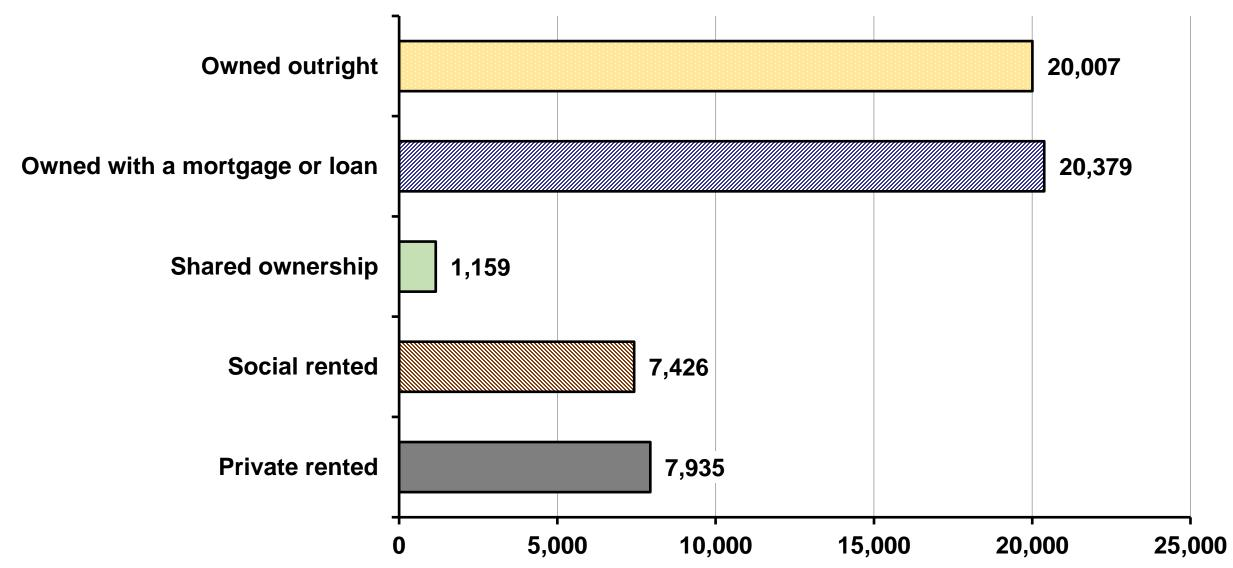




2.17a Borough: households by housing tenure (%)



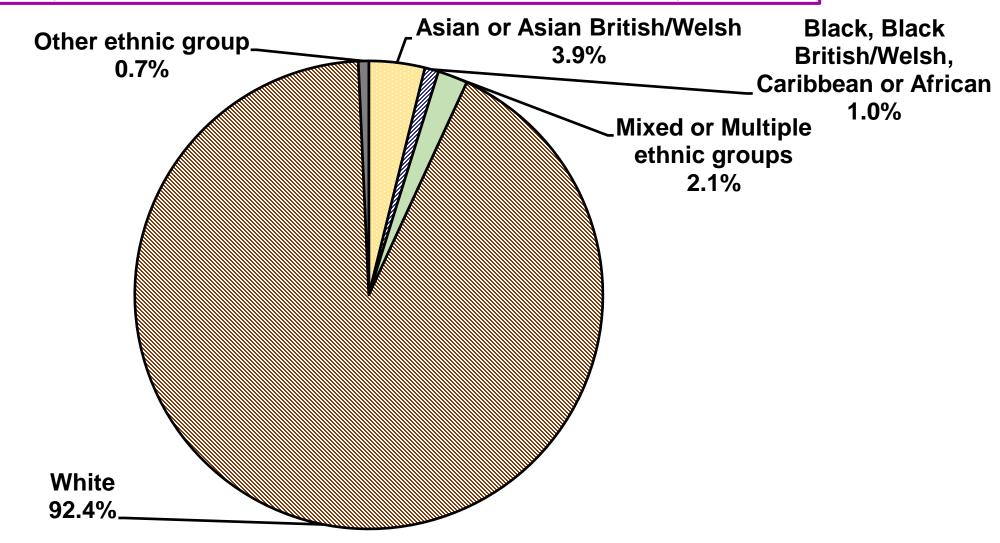
2.17b Borough: households by housing tenure (number)



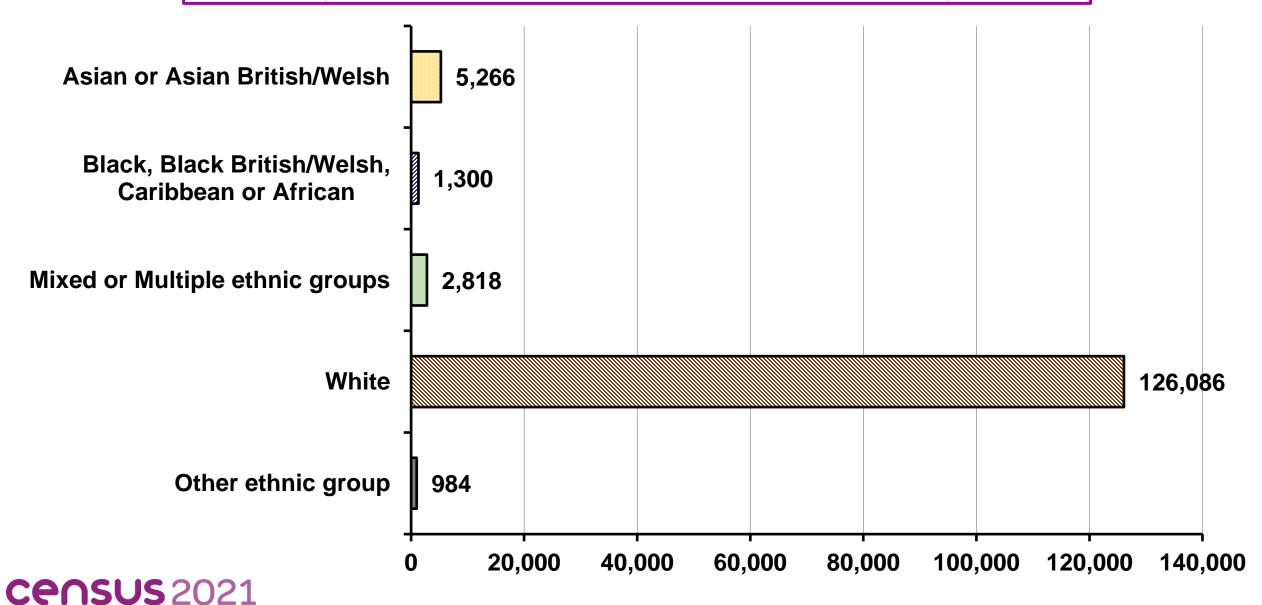


- Identity -

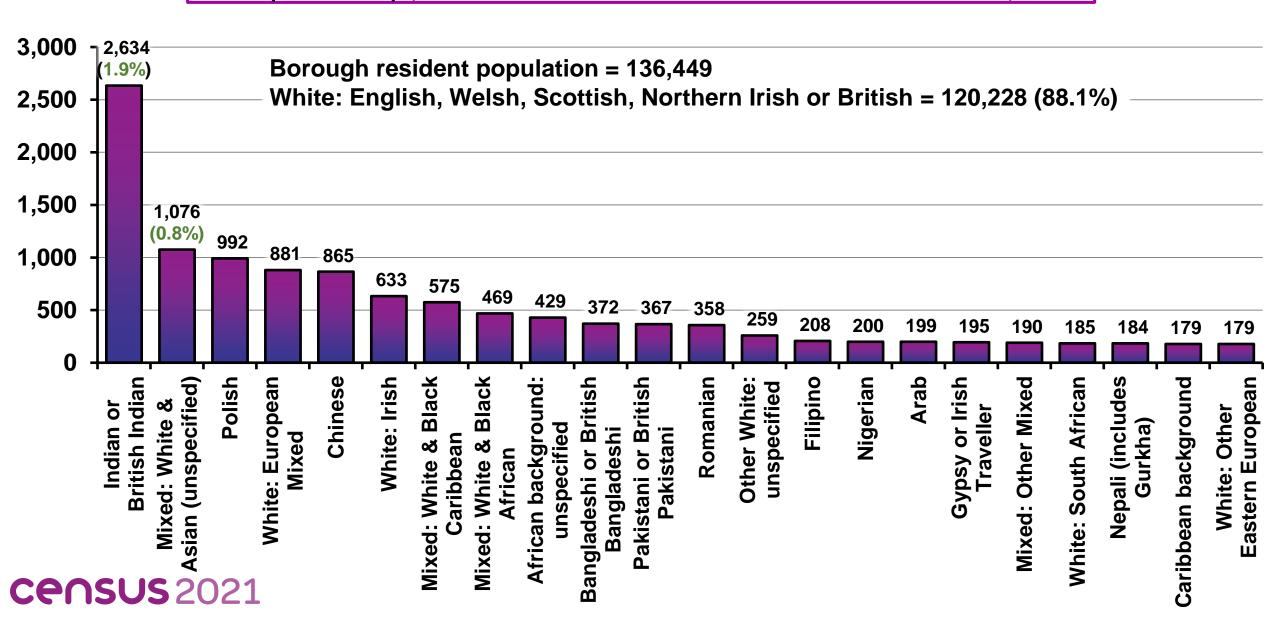
2.18a Borough: usual residents by ethnic group (%)



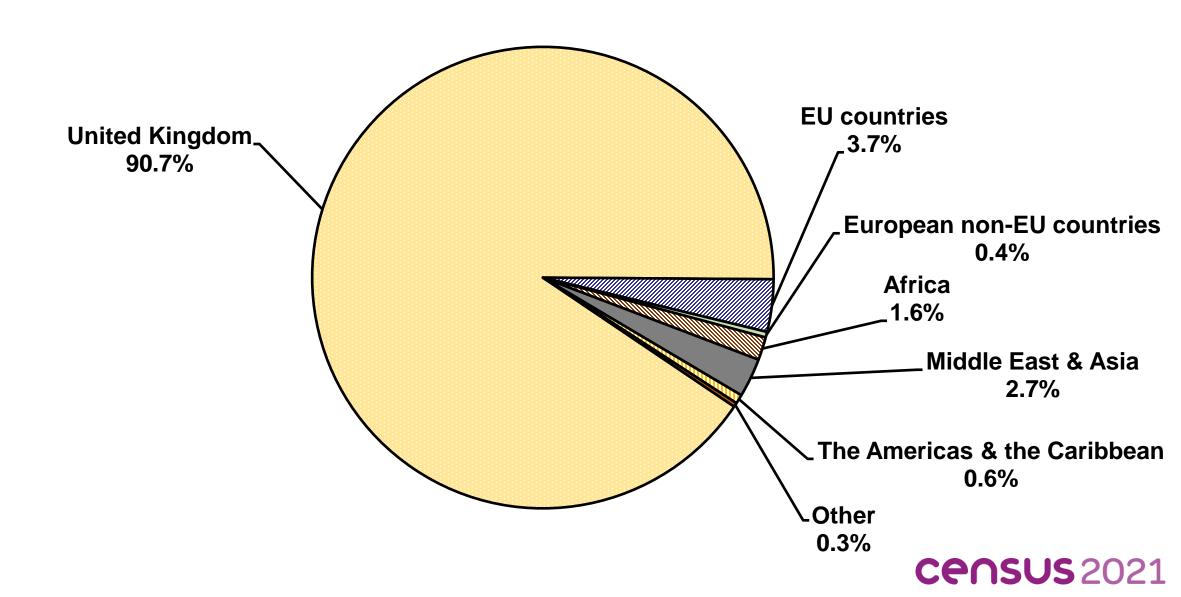
2.18b Borough: usual residents by ethnic group (number)



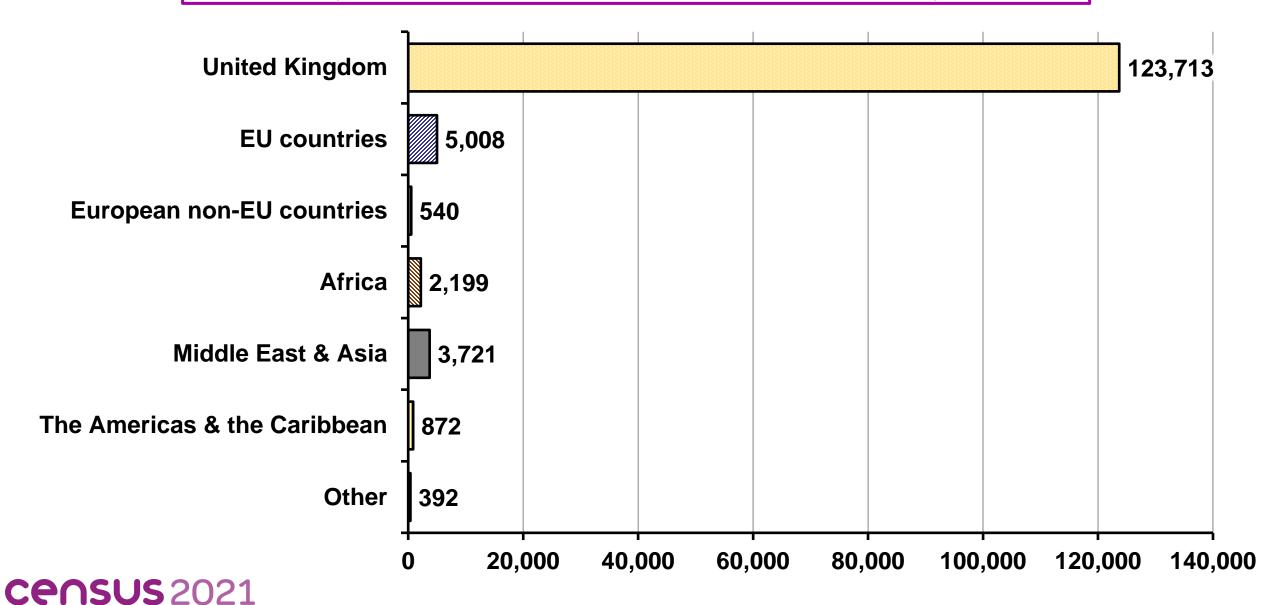
2.18c Borough: usual residents by ethnic group - detailed (number) (Source: Office for National Statistics, March 2021)



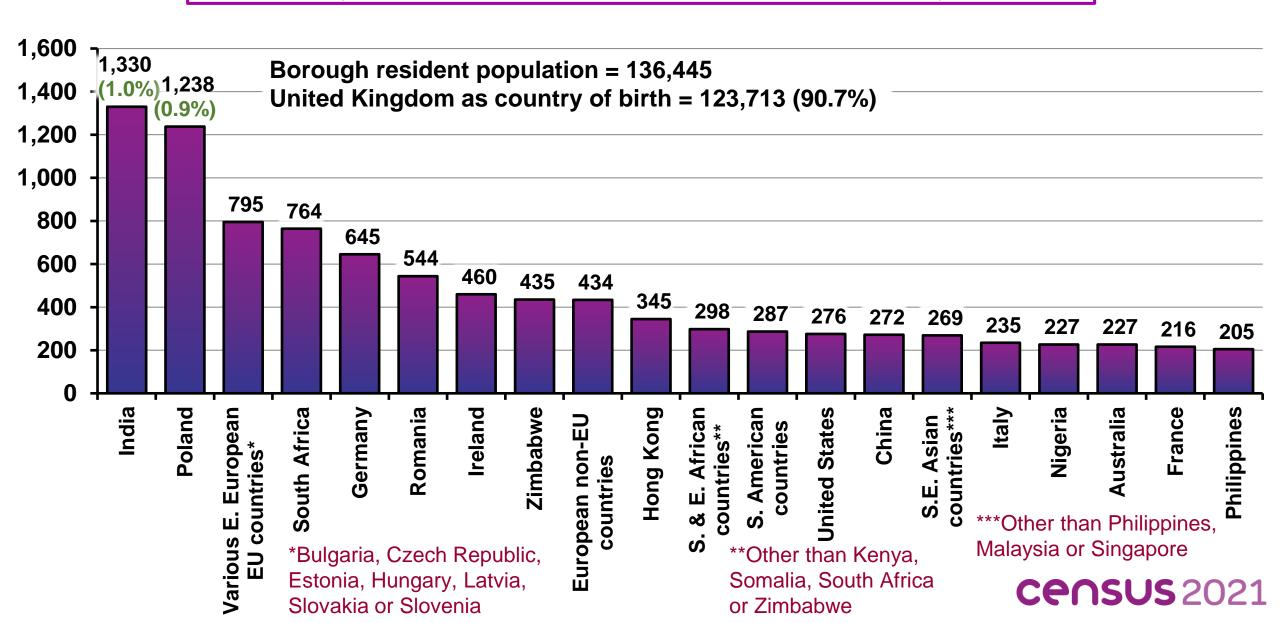
2.19a Borough: usual residents by country of birth (%)



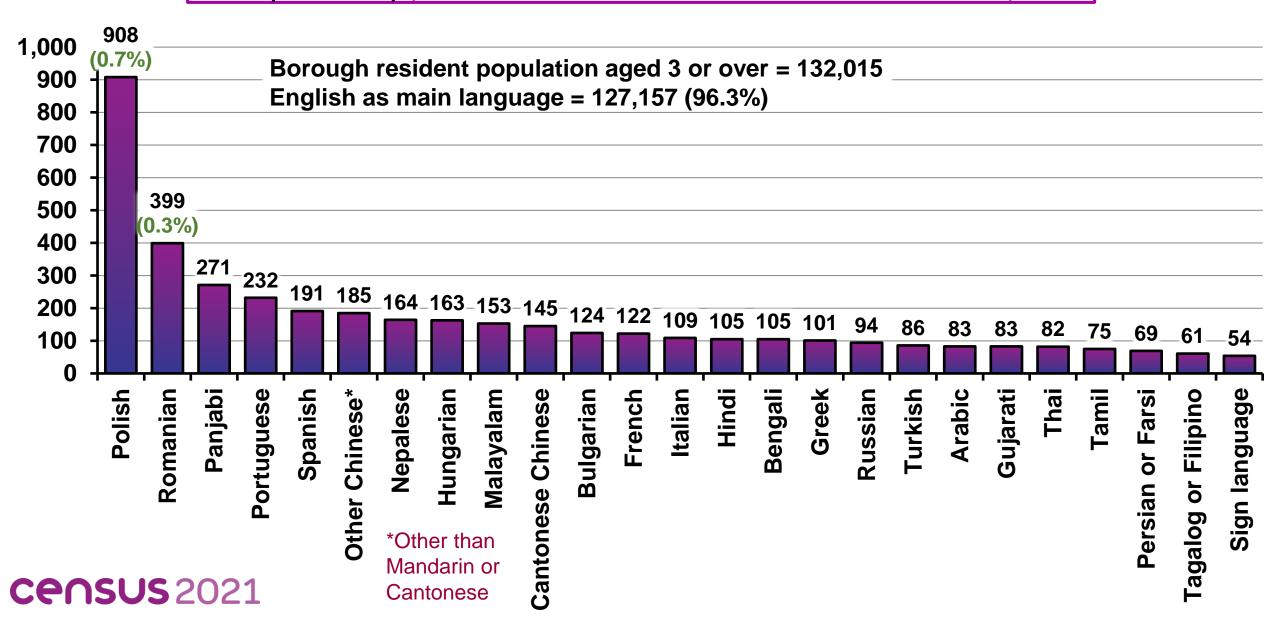
2.19b Borough: usual residents by country of birth (number)



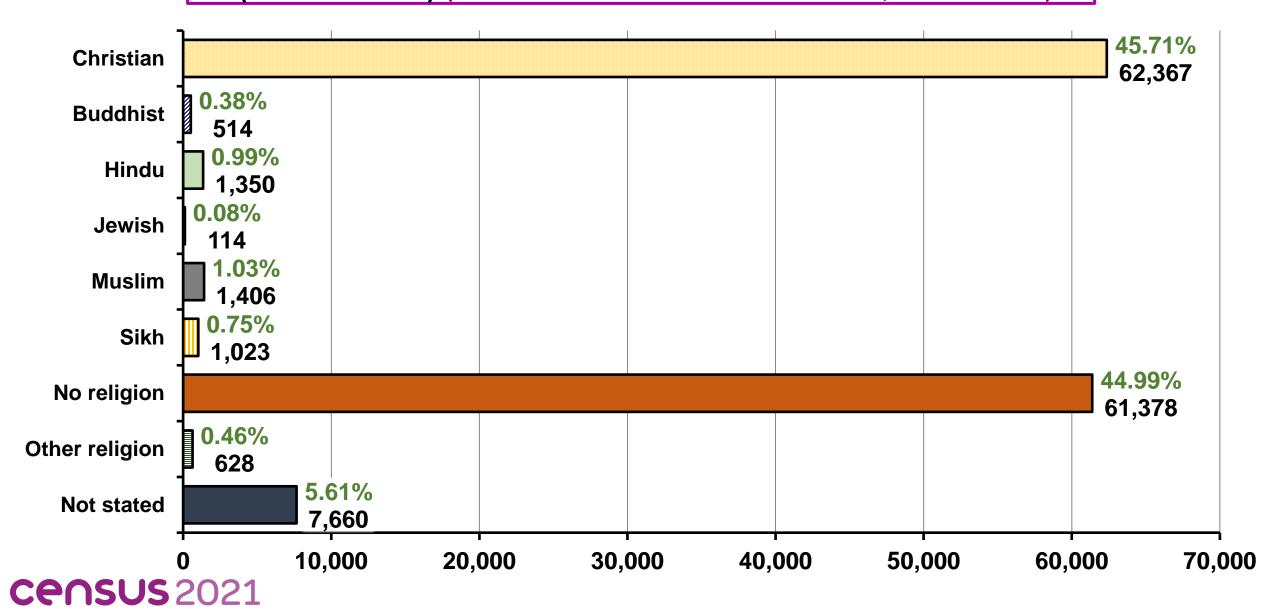
2.19c Borough: usual residents by country of birth (number)



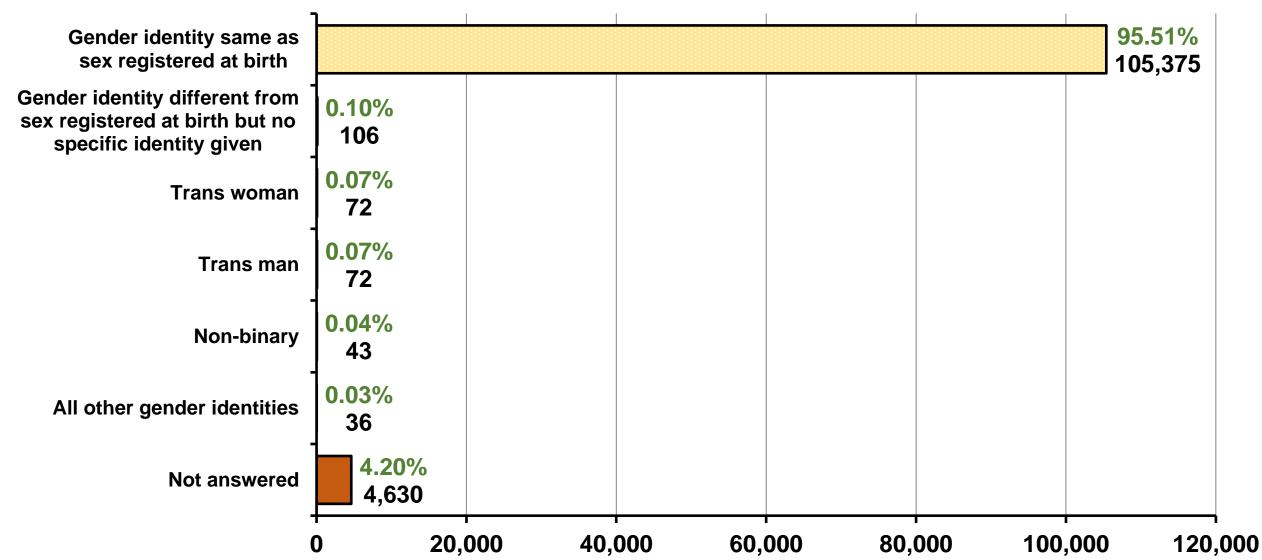
2.20 Borough: usual residents (aged 3+) by main language (number) (Source: Office for National Statistics, March 2021)



2.21 Borough: usual residents by religion (number & %) (Source: Office for National Statistics, March 2021)

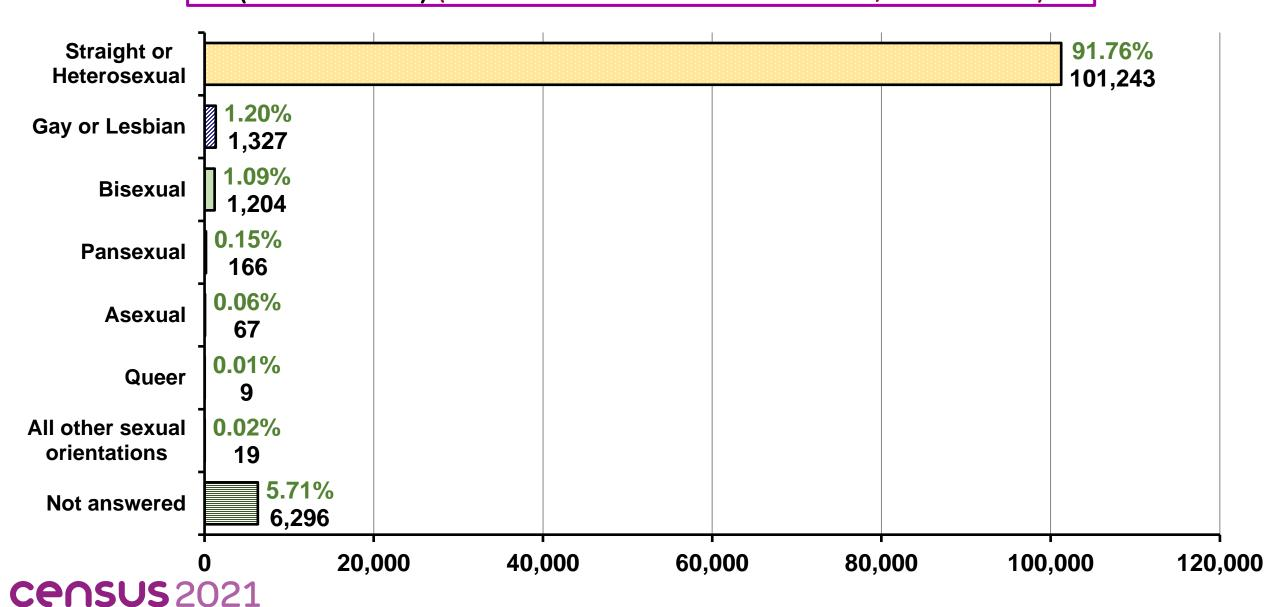


2.22 Borough: usual residents (aged 16+) by gender identity (number & %) (Source: Office for National Statistics, March 2021)





2.23 Borough: usual residents (aged 16+) by sexual orientation (number & %) (Source: Office for National Statistics, March 2021)





census 2021

