

### census 2021



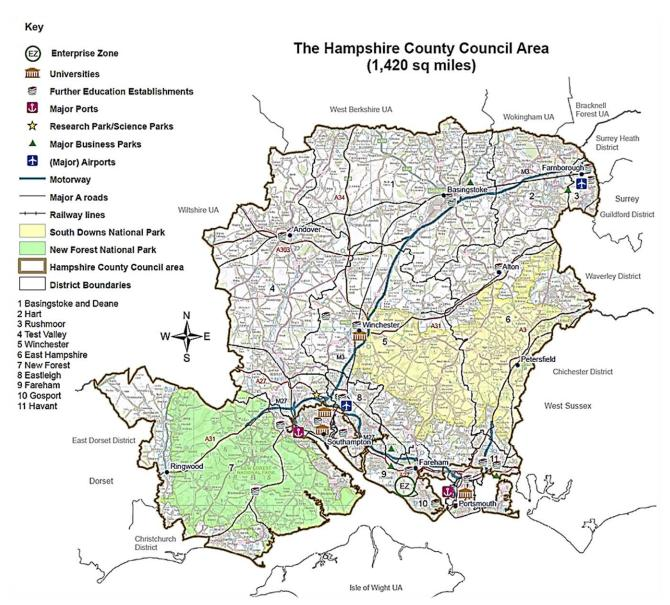
### - 0 Maps -

#### census 2021

#### 0.1 Maps of Hampshire Local Authorities



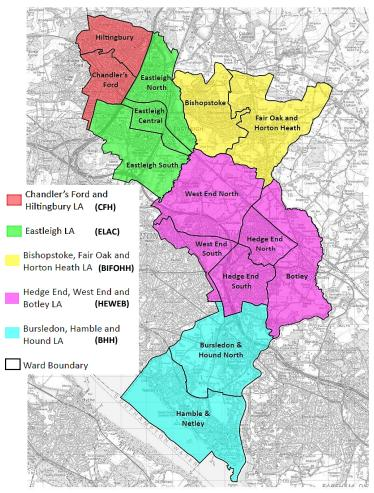
A. Boundaries



B. Geography

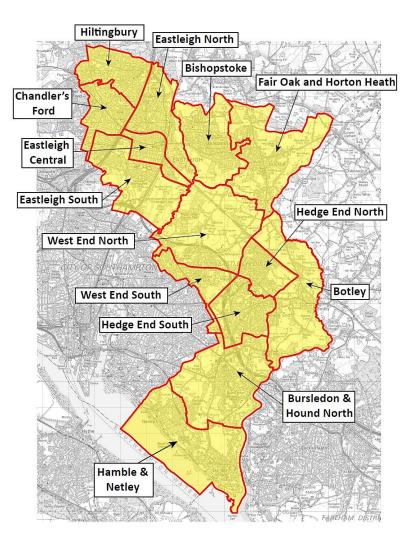
#### 0.2 Maps of Eastleigh Borough

#### Local Areas & Wards

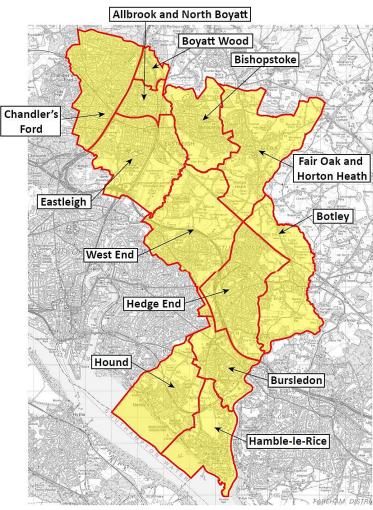


© Crown copyright and database rights 2023 Ordnance Survey (LA100019622)

#### Wards

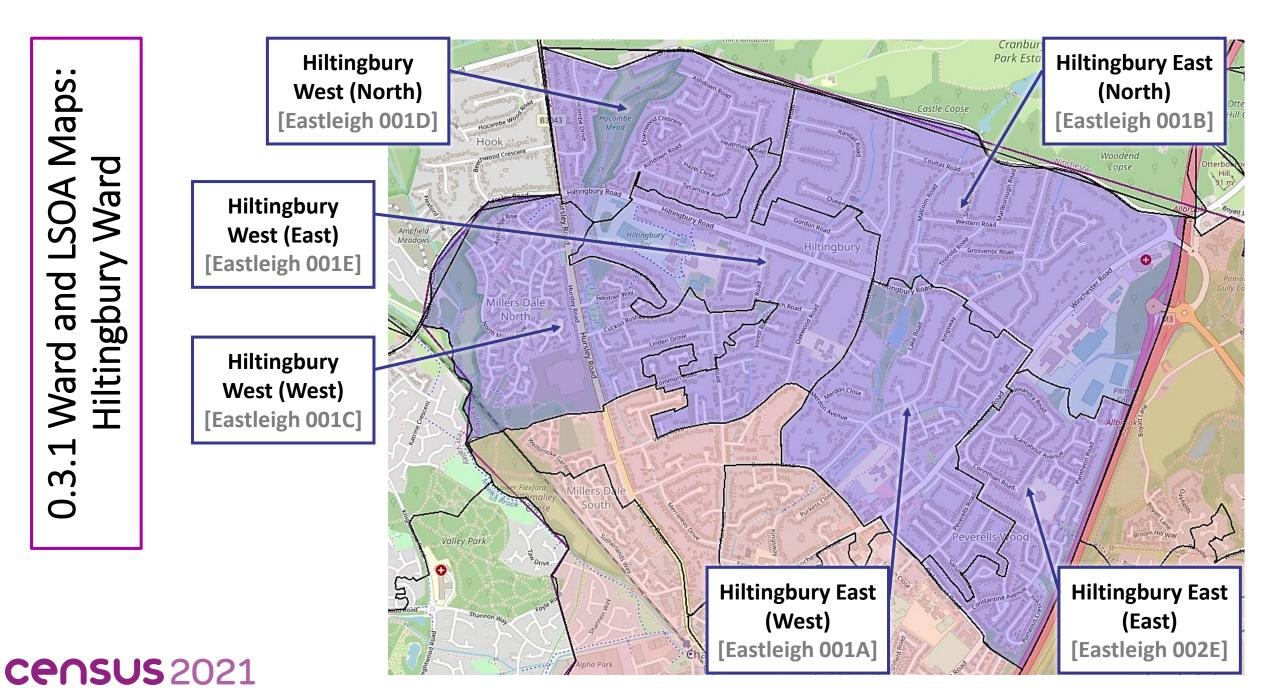


#### **Parishes**

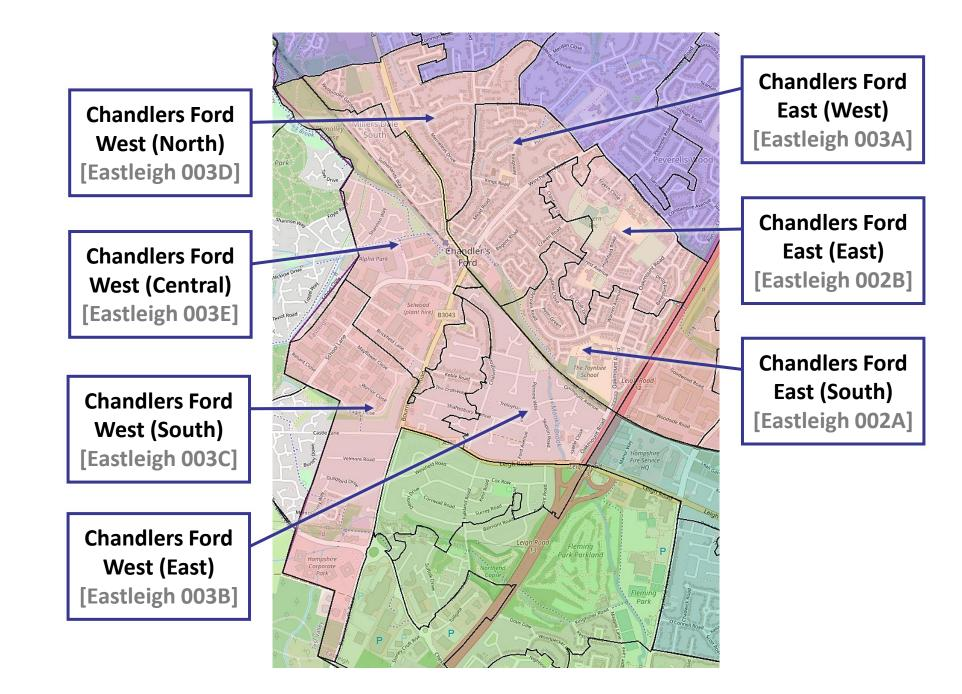


Crown copyright and database rights 2023 Ordnance Survey (LA100019622)

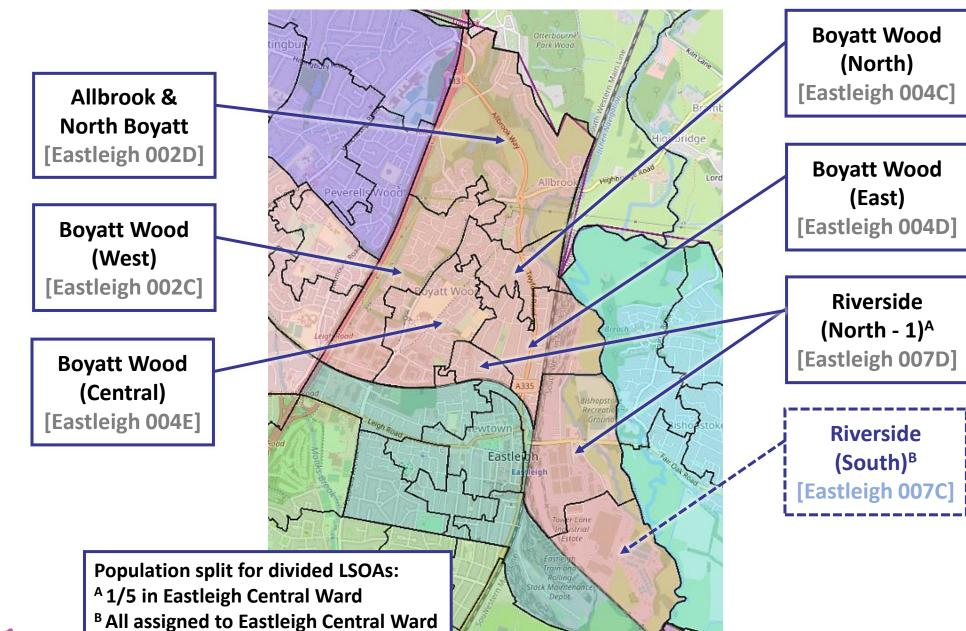
### Ward and LSOA Maps Hiltingbury Ward 0.3.1



## 0.3.2 Ward and LSOA Maps: Chandler's Ford Ward

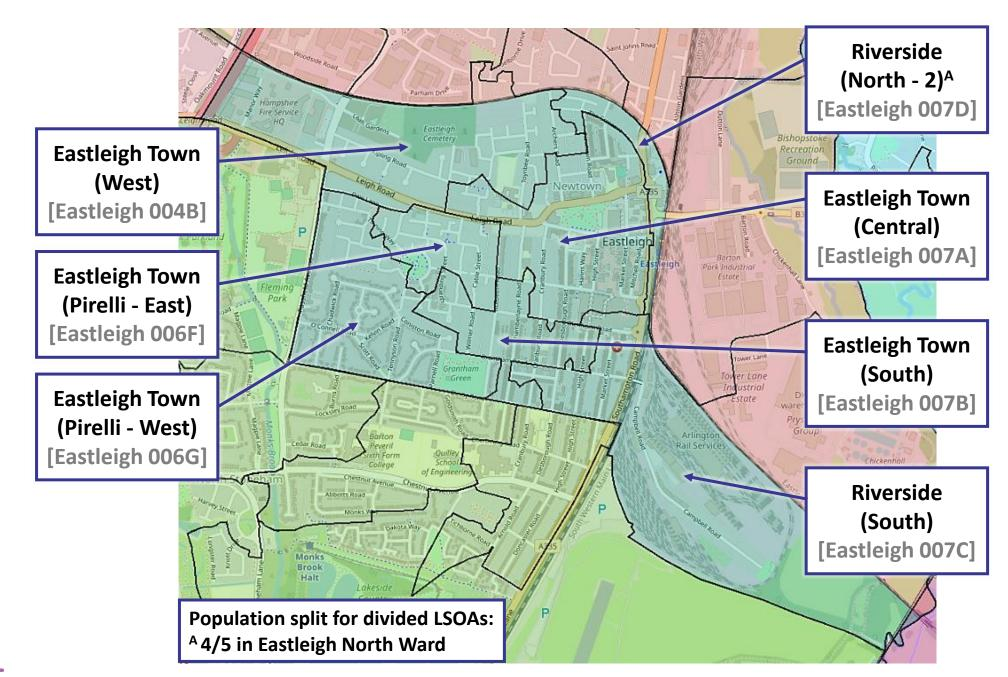


### .3 Ward and LSOA Maps Eastleigh North Ward m. 0.3

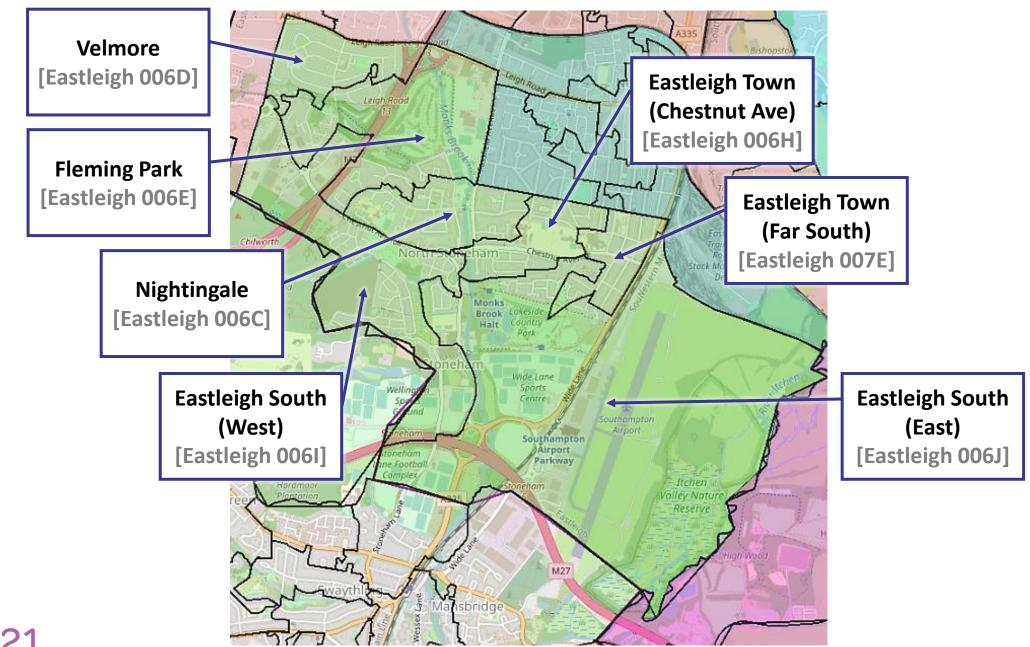


CENSUS 2021

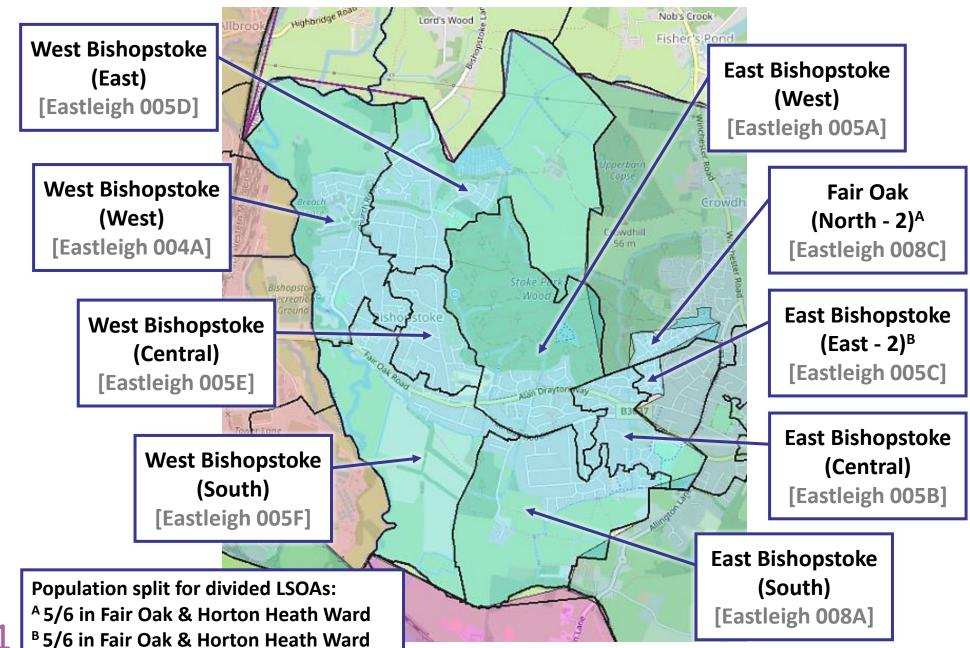
## 0.3.4 Ward and LSOA Maps Eastleigh Central Ward



## .5 Ward and LSOA Maps: Eastleigh South Ward 0.3.5 Ward

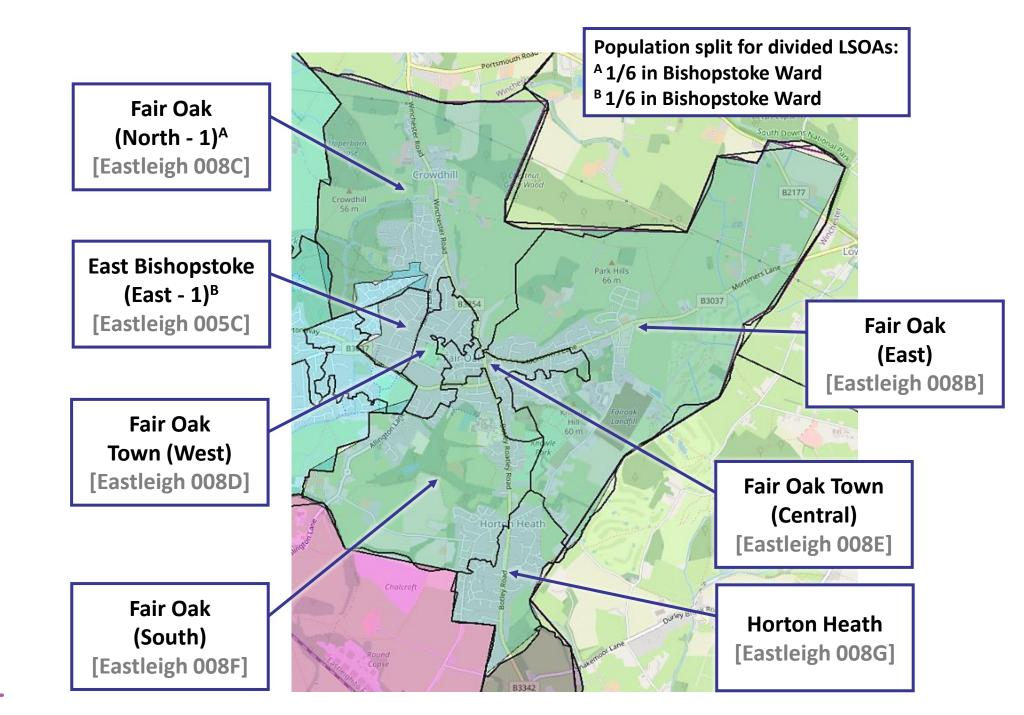


## 0.3.6 Ward and LSOA Maps Bishopstoke Ward

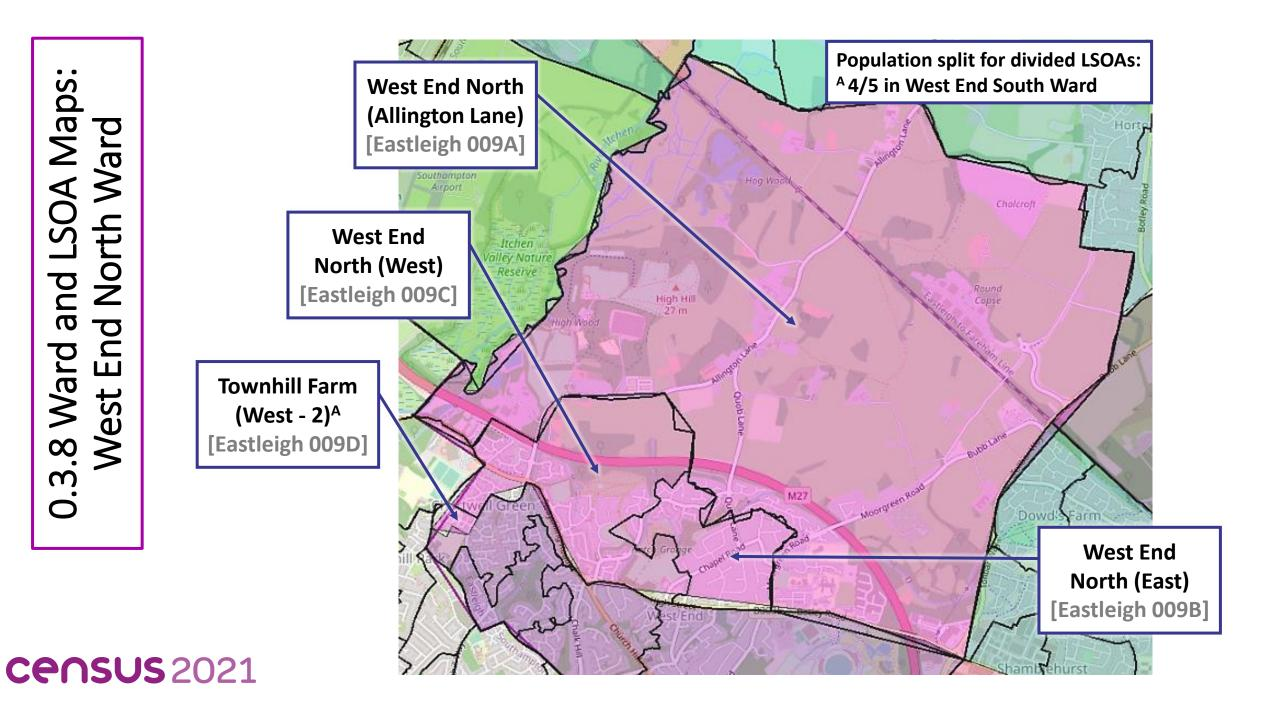


CENSUS 2021

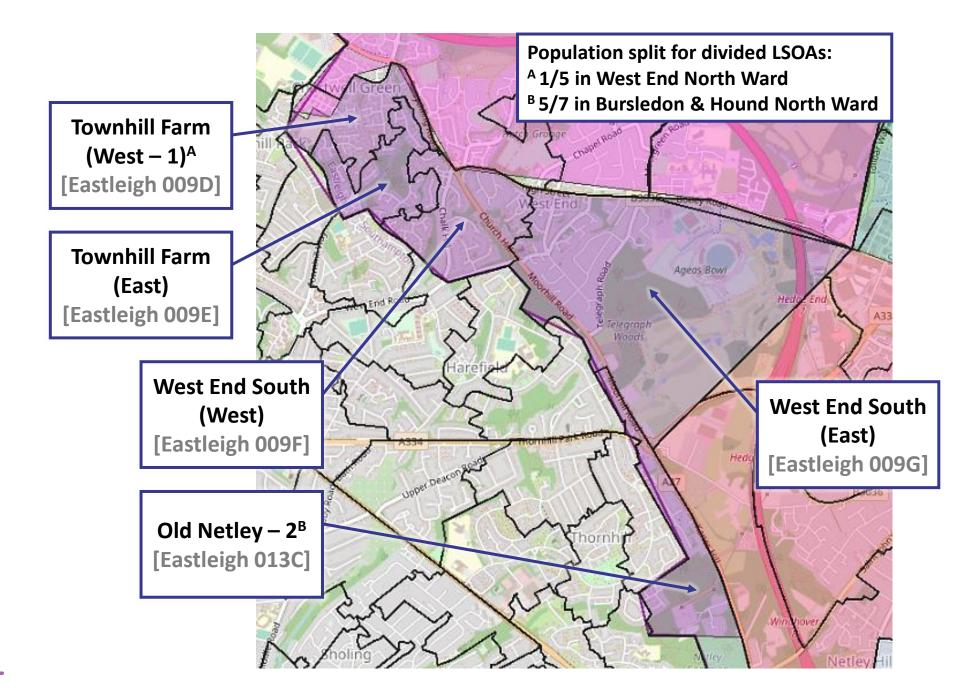
## 7.7 Ward and LSOA Maps: Oak & Horton Heath Ward m. Fair



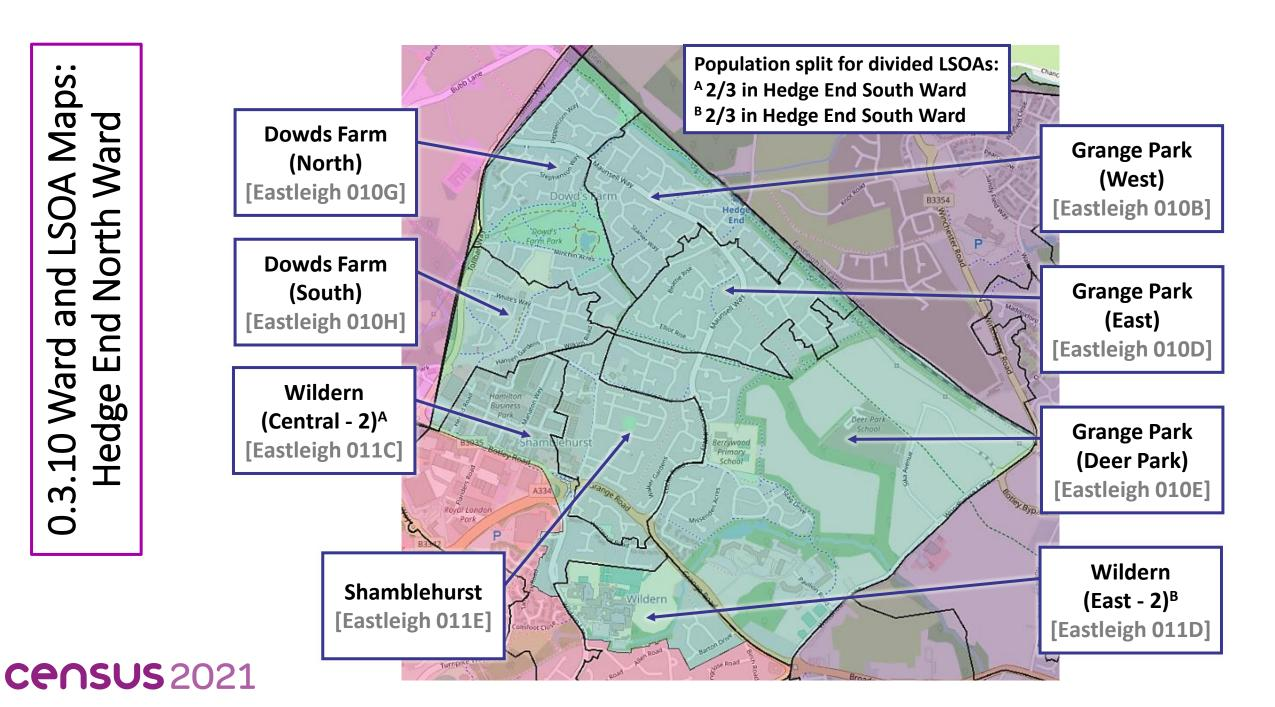
0.3.8 Ward and LSOA Maps: West End North Ward



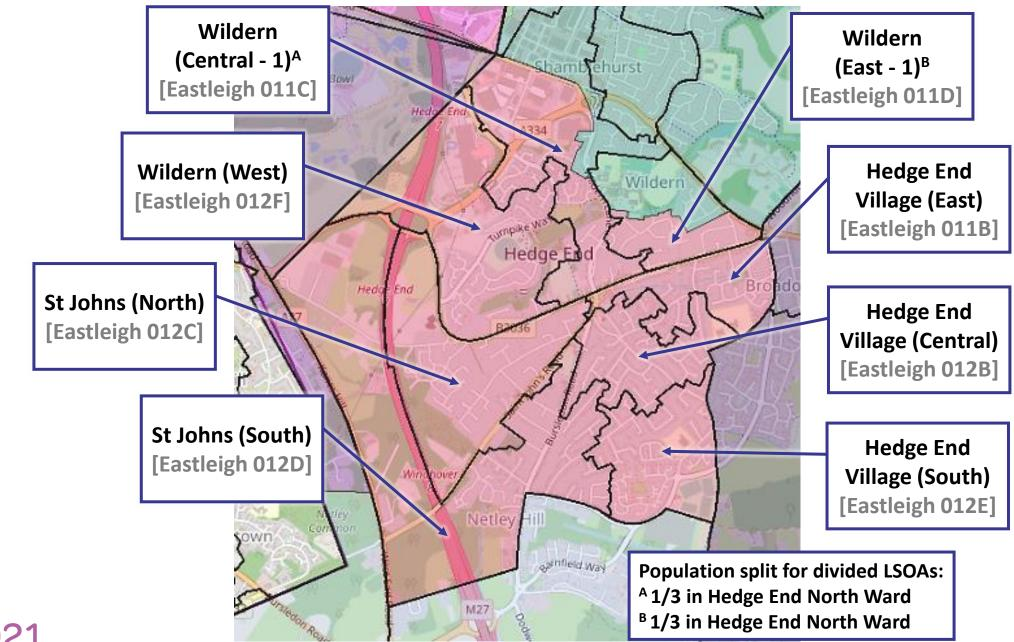
## 0.3.9 Ward and LSOA Maps: West End South Ward



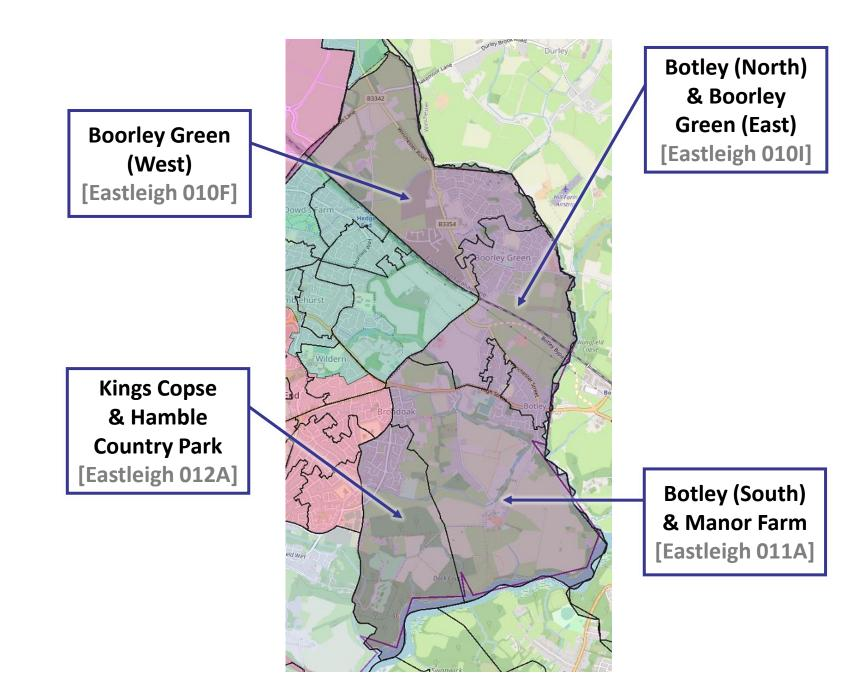
### rd and LSOA Maps End North Ward 0.3.10 Ward Hedge

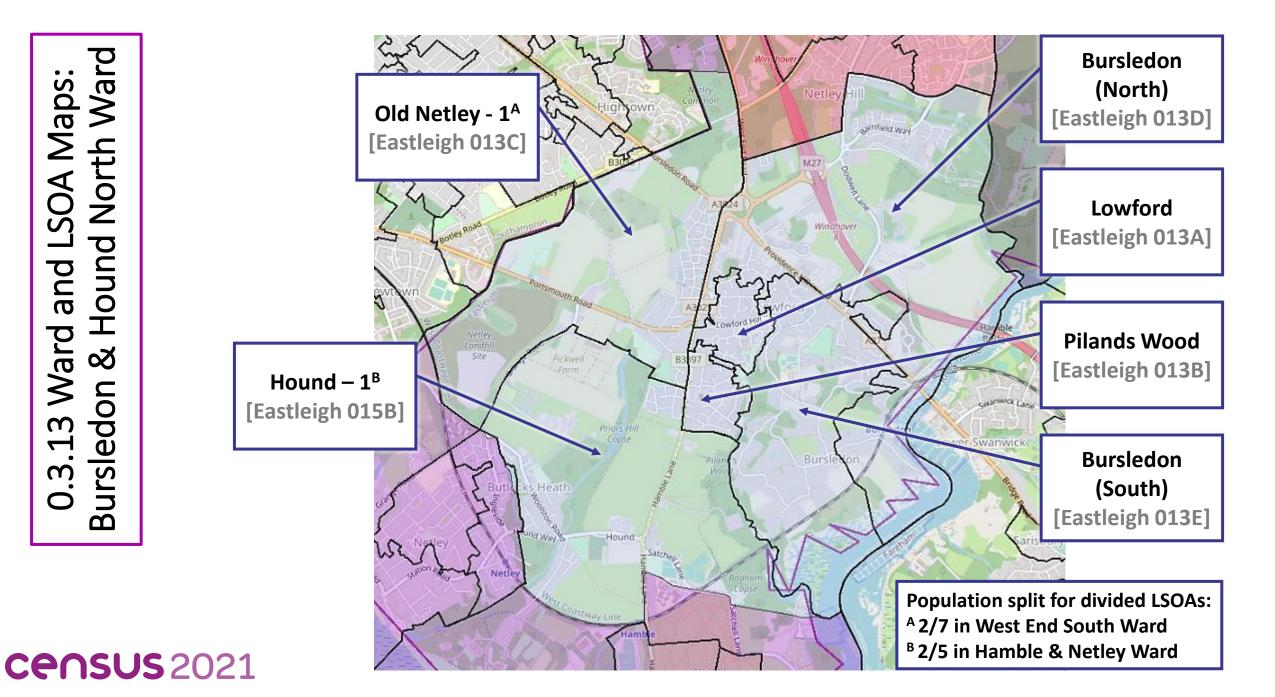


### rd and LSOA Maps: End South Ward Ward Hedge 0.3.11

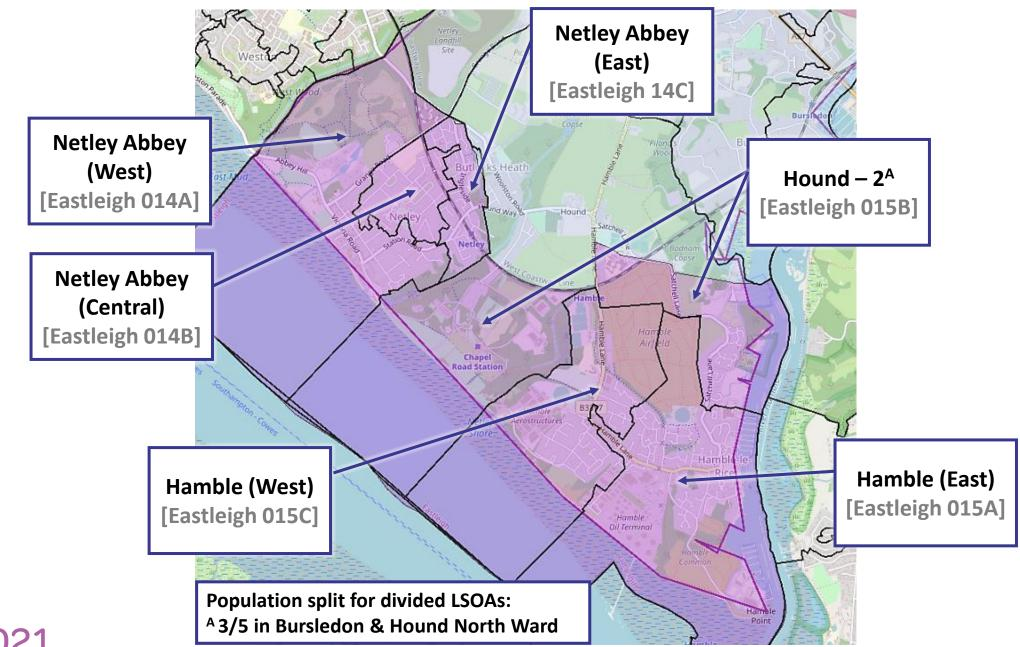


## 0.3.12 Ward and LSOA Maps: Botley Ward





# 0.3.14 Ward and LSOA Maps: Hamble & Netley Ward





### census 2021

